www.cambridge.org/tro

Research Article

Cite this article: Castillo DSC and Higa M (2024). Strengthening ecologically based rodent management in the Philippines using maximum entropy (MaxEnt) predictions. *Journal of Tropical Ecology*. **40**(e19), 1–13. doi: https://doi.org/10.1017/ S0266467424000208

Received: 22 November 2023 Revised: 3 June 2024 Accepted: 12 July 2024

Keywords:

Distribution; endemic species; habitat suitability; invasive species; *Rattus* species; rodent management

Corresponding author: Diane Shiela C. Castillo; Email: dianeshielacastillo1020@gmail.com

© The Author(s), 2024. Published by Cambridge University Press. This is an Open Access article, distributed under the terms of the Creative Commons Attribution licence (https://creative commons.org/licenses/by/4.0/), which permits unrestricted re-use, distribution and reproduction, provided the original article is properly cited.



Strengthening ecologically based rodent management in the Philippines using maximum entropy (MaxEnt) predictions

Diane Shiela C. Castillo^{1,2} in and Motoki Higa³

¹Kuroshio Science Program, Graduate School of Integrated Arts and Sciences, Kochi University, Kochi, Japan; ²Department of Environmental Science, College of Science, Central Luzon State University, Science City of Muñoz, Philippines and ³Faculty of Science and Technology, Kochi University, Kochi, Japan

Abstract

Rattus species pose a significant threat to the Philippines, causing substantial economic losses in agriculture and posing health risks to humans. While Ecologically Based Rodent Management (EBRM) has been developed to mitigate rodent outbreaks, its implementation is challenging, particularly in the face of climate and land use changes. In this study, we aimed to potentially enhance EBRM strategies by utilizing a high-performing modelling approach, MaxEnt, to predict the habitat suitability for Rattus species in the Philippines. This study revealed that forested areas exhibit high suitability for R. tanezumi, R. exulans, and R. everetti, with a notable degree of similarities in their habitat suitability. Furthermore, the model predicted that R. argentiventer, a species with no records in the mainland of Luzon, could potentially find suitable habitats in some areas of these regions, particularly in Central Luzon. Conversely, R. norvegicus was predicted to be highly suitable for areas with high-human population density, such as urban cities. The predictive model deepens our understanding of the interactions between *Rattus* species and their environments across the Philippines, which is crucial for identifying high-risk areas that require immediate intervention. These results have the potential to enhance the EBRM approach more effectively on a national scale. The EBRM strategy based on the predictive outcomes of the MaxEnt model is not only crucial for the Philippines but also serve as a guiding framework for other regions facing similar challenges with rodent populations.

Introduction

Rodents belonging to the family Muridae are the largest and one of the most fascinating groups of mammals (Krebs 2014, Heaney 2004, Heaney *et al.* 1998). The *Rattus* is the most diverse genus of rodents, with over 60 currently recognized species worldwide (Musser & Carleton 2005). Most *Rattus* species are restricted to natural habitats within their native ranges, but some species thrive in highly disturbed habitats (e.g., urbanized areas). Thus, many species have become agricultural and urban pests (Stuart *et al.* 2015, Aplin *et al.* 2003) and essential vectors of numerous pathogens that can be transmitted to humans and animals (Keesing & Ostfeld 2021, Meerburg *et al.* 2009). In the Philippines, *Rattus* species are a major pest of pre-harvest crops in the country, causing significant yield loss and financial hardship for smallholder farmers (Wondifraw *et al.* 2012, Brown *et al.* 2008, Singleton 2003). In addition, the country often suffers from rodent disease outbreaks, for instance, and the most significant one leptospirosis (Mendoza & Rivera 2019, Villanueva *et al.* 2014), causing the loss of many human lives in the country. The increased pressure on the food supply and the risk of disease emergence potentially caused by *Rattus* species has attracted more attention and become one of the central research priorities in the Philippines.

To address challenges posed by rodents, a holistic approach called *Ecologically Based Rodent Management (EBRM)* was developed (Singleton 1997). The EBRM is a widely accepted paradigm for rodent pest management that integrates three essential aspects: ecological, taxonomic, and socio-economic studies (Singleton *et al.* 2021). As the title implies, effective rodent management requires understanding rodent species' basic biology, spatial behaviour, and breeding ecology of rodents (Singleton *et al.* 2021, Singleton *et al.* 2007, Singleton 1997). This approach aims to maintain tolerable populations by reducing the availability of food and water, removing nesting/burrowing sites, and creating barriers to limit rodent movement (Singleton *et al.* 2007). EBRM has been implemented in the Philippines (Singleton *et al.* 2021, Brown *et al.* 2017) and various Asian countries, Australia, and eastern Africa (Singleton *et al.* 2010). It has been reported to be effective through coordinated community actions of smallholder farmers in countries like Indonesia, the Philippines, Vietnam, Myanmar, and Lao PDR (Herawati & Purnawan 2019, Brown *et al.* 2008, Palis *et al.* 2008, Brown *et al.* 2006).

The EBRM approach is effective across a variety of agricultural settings (Singleton et al. 2021, Brown et al. 2020) and more sustainable and environmentally friendly than chemical-induced techniques. However, implementing and monitoring EBRM may present significant challenges (Makundi & Massawe 2011), especially on a large scale. These challenges likely arise from the high adaptability of certain rodent species to climate and environmental changes (Auffray et al. 2009). Additionally, Jäkel et al. (2017) suggested that while EBRM has proven effective in managing rodent populations, there is now a need to develop models capable of predicting when and where rodent populations might occur. In response to these concerns, integrating modelling techniques for assessing species potential habitat and population dynamics could enhance the management of rodent pests, not just in agricultural contexts but also in varied landscapes experiencing climate and land use changes. Given the complexity and cost associated with understanding the ecological factors influencing rodent populations, developing a predictive model emerges as an essential tool. Such a model may help identify areas requiring immediate intervention and facilitate proactive management efforts.

In the realm of ecological modelling, species distribution models (SDMs) and population dynamics models have gained wide acceptance for their roles in conservation and management. SDMs, especially, are valued for their empirical approach to correlating species observation records with environmental predictors, using statistically or theoretically derived response surfaces (Kuloba et al. 2015, Elith et al. 2011). Their lower demands for extensive data, both in quality and quantity, render SDMs an efficient and cost-effective choice for enhancing EBRM strategies compared to other modelling tools. Among various SDMs, maximum entropy (MaxEnt) stands out for its consistently high predictive accuracy relative to other modelling approaches (Merow et al. 2013). MaxEnt's user-friendly nature (Khan et al. 2022), along with its ability to produce reliable results even with limited occurrence records (e.g. Moua et al. 2020, Nguyen et al. 2019, Papes & Gaubert 2007, Pearson et al. 2007), makes it particularly valuable tool. Furthermore, MaxEnt's ability to model complex ecological relationships (Kaky et al. 2020, Elith et al. 2006) enhances its utility in rodent ecology, especially in understanding how climate and environmental changes impact rodent populations. MaxEnt has been widely applied to model a diverse array of species globally, particularly for managing pest species (Qin et al. 2021, Gutiérrez et al. 2016), optimizing vector control efforts (Dicko et al. 2014), assessing the potential distribution of invasive pests under climate change (Tang et al. 2021), and addressing forest pest concerns (Wei et al. 2022).

Extensive field surveys have established the habitats, distributions, and ecological information of some Rattus species in the Philippines. These comprehensive details are essential for implementing effective EBRM strategies. Despite existing efforts, there remains an urgent need for detailed studies that apply habitat-based statistical analyses to re-evaluate our understanding of the ecological patterns of rodent species. This critical gap in research represents a significant opportunity for advancing ecological knowledge and management strategies within the national context, an area that has not been explored to date according to our knowledge. Thus, our study is guided by three primary objectives: Firstly, to employ the MaxEnt model using museum records to generate habitat suitability models for selected Rattus species and analyse the habitat suitability similarities among these species. Secondly, to identify regions where conditions might be favourable for the Rattus species, highlighting potential

high-risk areas for possible infestation. Lastly, to offer a costeffective and practical method for enhancing the EBRM strategy based on the predictive outcomes of the MaxEnt model.

Materials and methods

Study area

The Philippines, an archipelagic Southeast Asian country in the western Pacific Ocean (Figure 1), is a critical study area for rodent research, particularly because rice is fundamental to the nation's cultural heritage (Zapico *et al.* 2020), economic stability (Silva & Ramisch 2018), and food security (Stuecker *et al.* 2018). Recognizing this, the country dedicates considerable resources to studying the effects of rodents on rice crops and the effectiveness of control measures against rodent-borne diseases (e.g., Lorica *et al.* 2020, Jones *et al.* 2017, Meerburg *et al.* 2009).

Species records and environmental data

The Philippines is home to three rodent families within the order Rodentia: Sciuridae (9 species), Hystricidae (1 species), and Muridae (64 species), the latter of which includes Rattus species (Heaney et al. 2010). Due to limited records with spatial coordinates for many Rattus species (fewer than 10 records), this study focuses on five *Rattus* species. Four are considered invasive: the Oriental Asian House Rat (Rattus tanezumi Temminck 1844), the Brown Rat (Rattus norvegicus Berkenhout 1769), the Polynesian Rat (Rattus exulans Peale 1848), and the Rice Field Rat (Rattus argentiventer Robinson & Kloss 1916). Additionally, one endemic species, the Philippine Forest Rat (Rattus everetti Gunther 1879), is included in the analysis. The former four invasive species are widely distributed and are the main rodent pest species in agricultural, agro-forest, and urban areas (Lorica et al. 2022, Syahputri & Priyambodo 2020, Heaney et al. 2016). Despite its status as an endemic species, R. everetti is also included in this study because it is frequently observed in upland agricultural areas (agro-forestry) and often found coexisting with some invasive Rattus species (Stuart et al. 2016).

The occurrence records of five Rattus sp. were obtained from various reputable sources to ensure a comprehensive data set for species model simulation. The primary source of data was the Global Biodiversity Information Facility (GBIF), widely accepted for biodiversity data. Supplementary records were retrieved from two other trusted sources: the synopsis of the Philippines Mammals (Heaney et al. 2010) and the University of the Philippines Los Baños-Museum of Natural History (UPLB-MNH). To ensure the quality and reliability of the data set, extensive data pre-processing and cleaning were conducted using the R package, "CoordinateCleaner ver 3.0" (Zizka et al. 2019) within R ver. 4.1.2 (R Core Team 2021). This involved removing records assigned to country or province centroids, open oceans, and locations of biodiversity institutions such as museums, zoos, and universities. Furthermore, records lacking precise coordinates but accompanied by locality descriptions were georeferenced using QGIS ver. 3.22 (QGIS 2021) following the recommendations of Wieczorek et al. (2004) to ensure the accuracy of these records. In total, the data set comprised 201 records for R. everetti, 170 records for R. tanezumi, 157 records for R. exulans, 29 records for R. argentiventer, and 23 records for R. norvegicus were obtained for the species model simulation (see Supplemental Figure S1).

The environmental data that were utilized for this study were 10-meter resolution of 10 categories of land cover map

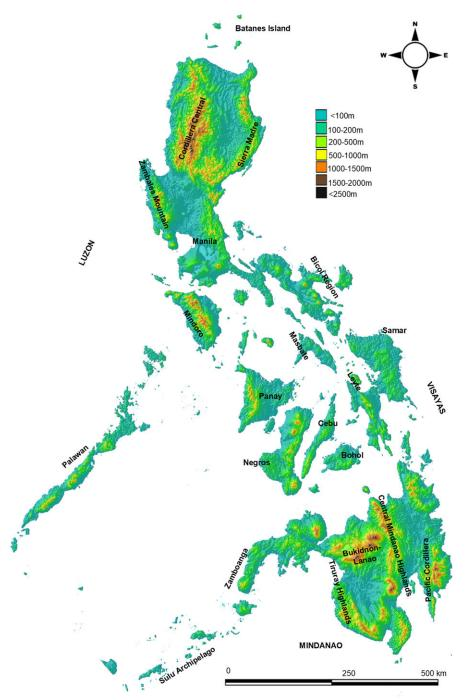


Figure 1. Philippine Physical Map (11°41'52.21' N 122° 37'18.32'E) showing major highlands in the primary groupings of the three islands (Luzon, Visayas, and Mindanao).

Source: Elevation Base Map retrieved from www.world clim.org and processed in Quantum GIS ver.3.22.

(ESRI 2021); nineteen climatic variables with 30 seconds (~ 1 km² spatial resolution) (Fick & Hijmans 2017; retrieved from www.worldclim.org) and ~1 km² (1 km × 1 km) resolution of cumulative human pressure on the environment (Venter et al. 2018) (see Supplemental Tables S1 and S2). A package "multiColl ver. 2.0" (Salmerón et al. 2021) was used to check the cross-correlation of the thirty environmental variable predictors to ensure incorrect inferences and predictions will be avoided. A cut-off threshold was used to reduce the influence of highly correlated variables. The selection of environmental variables considered the following criteria: pairwise correlation coefficient $|\mathbf{r}|$ of >0.7; Condition Number (CN) of >30;

Determination of Correlation Matrix (D) closer to 1 affirms no collinearity; and variance inflation factor (VIF) of >10 (see Dormann *et al.* 2013). These environmental data, including the species records, were processed in GRASS GIS to aggregate all data in \sim 1 km × 1 km spatial resolution.

Model development

The occurrence records of *Rattus* species may not be collected uniformly across their distribution range due to variations in data collection methods employed by different individual researchers. This selective sampling can result in an uneven distribution of

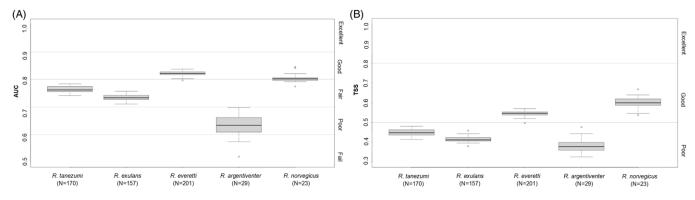


Figure 2. MaxEnt model performance evaluation for five *Rattus* sp. The figure indicates the area under the curve (AUC) (A) and True Skills Statistics (TSS) (B) evaluation for each *Rattus* species. The left y-axis of the figures denotes the range of AUC and TSS values of model metrics, while the right y-axis indicates the interpretation of the model metric values.

records across the country. To correct spatial sampling bias, we generated Gaussian Kernel Density map of occurrence records (Elith et al. 2010), as we had no information on the inherent bias of the data sets. This density map was used as bias file in MaxEnt to allocate 10,000 background sampling points across the study area. This method is commonly used to smooth out data point clusters for reducing sampling bias (Liu et al. 2018, Fourcade et al. 2014). MaxEnt employs a logistic regression algorithm to analyse the correlation between environmental variables and the occurrence (Merow et al. 2016, Elith et al. 2011, Phillips et al. 2006) of Rattus species. This analysis was further enhanced by employing the package "MIAmaxent ver.1.2" (Vollering et al. 2019), which aided in selecting important environmental variable predictors for each Rattus species. This package provides tools for user-controlled transformation of explanatory variables, selection of variables by nested model comparison and flexible model evaluation. This follows principles based on the maximum-likelihood interpretation of maximum entropy modelling (Halvorsen et al. 2015), and uses infinitely weighted logistic regression for model fitting (Fithian & Hastie 2013). This method ensures simpler vet effective models with reduced overfitting risk, focusing on variables that significantly enhance predictive accuracy for each Rattus species (Vollering et al. 2019).

This study used the MaxEnt modelling approach, specifically employing the "FLEXSDM ver. 1.3.0" package (Velazco et al. 2022), to build a predictive model for Rattus species. This method involved partitioning the data set for threefold cross-validation to maximize the efficiency of the data set for training and validation purposes. To further evaluate the model's robustness, 100 separate runs of each Rattus species model were conducted. The outcomes of these runs were then averaged together to create a single predictive map. This map represents the average predictive metric outcome across all 100 iterations, providing a more reliable measure of the model's performance. A sensitivity of 95% (Pearson et al. 2004) was used as the threshold dividing potential distribution areas and non-distribution areas. These potential distribution area maps were overlaid on the land cover map to identify regions where conditions might be favourable for the Rattus species, highlighting potential high-risk areas for possible infestation, particularly for invasive species.

The model's accuracy was assessed using two key metrics: the area under the curve (AUC) and True Skill Statistics (TSS). A value greater than 0.5 for the AUC metric suggests that the model's predictions are better than chance (Liu *et al.* 2018). As for the TSS metric, a value below 0.5 indicates poor model performance, while

a value above 0.8 is considered excellent (Pramanik *et al.* 2018). Furthermore, we utilized Schoener's D metric to quantify habitat suitability similarities among *Rattus* species, ranging from 0 (no similarity) to 1 (complete similarity) (Schoener 1968).

Results

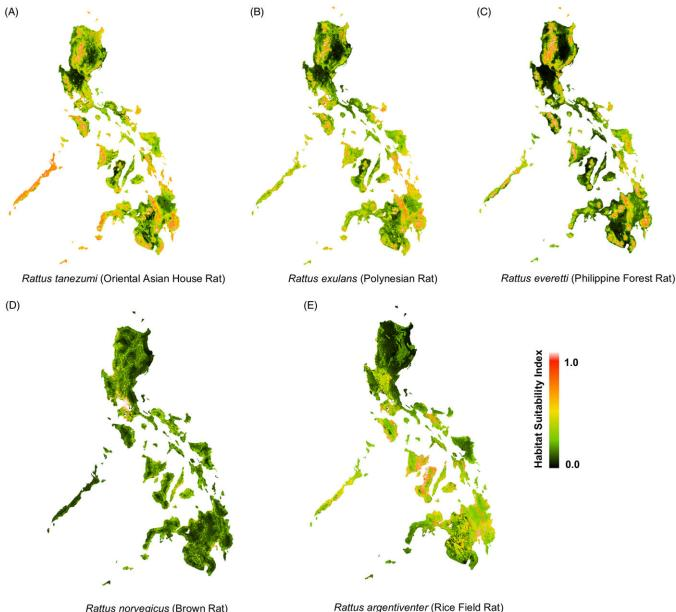
Model performance and environmental factors influencing Rattus species

Rattus tanezumi

The SDM performance for R. tanezumi (N = 170) was fair $(AUC = 0.77 \pm 0.01; TSS = 0.45 \pm 0.02)$ (Figure 2). The model predicts that R. tanezumi is highly suitable in mountainous regions (forest areas) of the main Luzon island, including Mindoro and Palawan, as well as in Central and Western Visayas, Northern and Southern Mindanao (Figure 3-A). The key environmental variables influencing the habitat suitability of R. tanezumi as predicted by the model were mean annual temperature (BIO1), mean diurnal temperature range (BIO2), temperature seasonality (BIO4), precipitation of the wettest quarter (BIO16), precipitation of the driest quarter (BIO17), forest (LULC2), agricultural crops (LULC5), flood vegetation (LULC6), built-up/residential areas (LULC7), and cumulative human pressure on the environment (HFP) (Table 1). Among the Rattus species, R. tanezumi demonstrates a high degree of similarity in habitat suitability with R. exulans (Figure 4). The response pattern of R. tanezumi to the environmental variables is detailed in Supplemental Figure S2.

Rattus exulans

The SDM performance for *R. exulans* (N = 157) was fair (AUC = 0.73 ± 0.01; TSS = 0.41 ± 0.02) (Figure 2). This species and *R. tanezumi* exhibited similar environmental variables (Supplemental Figures S2 and S3), demonstrating a high degree of similarity in habitat suitability between these species when the data were collected (Figure 4). The environmental variables include mean annual temperature (BIO1), mean diurnal temperature range (BIO2), temperature seasonality (BIO4), precipitation of the wettest quarter (BIO16), precipitation of the driest quarter (BIO17), forest (LULC2), agricultural crops (LULC5), flood vegetation (LULC6), built-up/residential areas (LULC7), and cumulative human pressure on the environment (HFP) (Table 1). The response pattern of *R. exulans* to the environmental variables is detailed in Supplemental Figure S3.



Rattus norvegicus (Brown Rat)

Figure 3. Predicted habitat suitability for five Rattus species in the Philippines.

Rattus everetti

The SDM performance for *R. everetti* (N = 201), the only endemic species in this study, was good (AUC = 0.82 ± 0.00 ; TSS = 0.54 ± 0.01) (Figure 2). The model predicts that the elevated and mountainous regions (forest areas) of Luzon, Visayas, and Mindanao are highly suitable habitats for this species (Figure 3-C). Conversely, the model predicted that lowland agricultural areas, primarily in Luzon and a few regions in Visayas and Mindanao, especially those characterized as prime agricultural lands around main urban areas and high population density areas, are unsuitable for R. everetti (Figure 3-C). The environmental variables influencing the habitat suitability of this species were mean annual temperature (BIO1), mean diurnal temperature range (BIO2), temperature seasonality (BIO4), precipitation of the driest quarter (BIO17), forest (LULC2), agricultural crops (LULC5), and cumulative human pressure on the environment (HFP) (Table 1). The R. everetti also demonstrates moderate similarity in habitat suitability with both

R. tanezumi and R. exulans (Figure 4). The response pattern of R. everetti to the environmental variables is detailed in Supplemental Figure S4.

Rattus norvegicus

The SDM performance for R. norvegicus (N=23) was fair $(AUC = 0.79 \pm 0.02; TSS = 0.58 \pm 0.02)$ (Figure 2). R. norvegicus is predicted to be highly suitable in highly urbanized areas (e.g., Greater Metro Manila) in the Philippines (Figure 3-D). The environmental variables influencing the distribution of this species were agricultural crops (LULC5), built-up/residential areas (LULC7), forest area (LULC2), and cumulative human pressure on the environment (HFP) (Table 1). Compared to prior species, R. norvegicus exhibits a low degree of similarity in habitat suitability with the other Rattus species (Figure 4). The response pattern of R. norvegicus to the environmental variables is detailed in Supplemental Figure **S5**.

Species	Environmental variables	Endemicity (IUCN 2022)	Habitat preference	Example references on recorded habitat preferences of <i>Rattus</i> species
Rattus everreti	BIO1, BIO2, BIO4, BIO17, LULC2, LULC5, HFP	Native/ Endemic	Primary forest, lowland montane, mossy forest, disturbed forest, lowland forest, agro-forest	(Heaney <i>et al.</i> 2016, Stuart <i>et al.</i> 2015, Stuart <i>et al.</i> 2012, Balete <i>et al.</i> 2009, Salibay & Luyon 2008, Ong & Rickart 2008, Rickart <i>et al.</i> 1993)
Rattus tanezumi	BIO1, BIO2, BIO4, BIO16, BIO17, LULC2, LULC5, LULC6, LULC7, HFP	Invasive	Cropland (low and upland), second- growth forest, lowland forest, montane forest, residential areas, and grassland/ shrub	(Reginaldo <i>et al.</i> 2021, Castillo & Paller 2018, Stuart <i>et al.</i> 2015, 2016, Morand <i>et al.</i> 2015, Rickart <i>et al.</i> 2011, Salibay & Luyon 2008, Ong & Rickart 2008)
Rattus exulans	BIO1, BIO2, BIO4, BIO16, BIO17, LULC2, LULC5, LULC6, LULC7, HFP	Invasive	Cropland (low and upland), second- growth forest, montane forest, residential, agro-forest	(Reginaldo <i>et al.</i> 2021, Morand <i>et al.</i> 2015, Shiels <i>et al.</i> 2014, Rickart <i>et al.</i> 2011; Ong & Rickart 2008, Rickart <i>et al.</i> 1993)
Rattus norvegicus	LULC5, LULC7, LULC2, HFP	Invasive	Mainly in cities, occasionally cropland, low forest elevations	(Salibay & Luyon 2008, Russell & McClelland 2022, Byers et al. 2019, Castillo & Paller 2018, Morand et al. 2015, Aplin et al. 2011)
Rattus argentiventer	BIO2, BIO4, BIO17, LULC2, LULC5, HFP	Invasive	Cropland, open grassland, and swampy grassland, seldom in high elevational areas of forest	(Cosson <i>et al.</i> 2014, Htwe <i>et al.</i> 2012, Singleton <i>et al.</i> 2010, Tristiani <i>et al.</i> 2003)

Table 1. Important environmental variables most likely influence each Rattus species distribution and their endemicity and habitat preferences

Note: Description of the abbreviated final environmental variables are as follows: BIO1-mean annual temperature; BIO2-mean diurnal temperature range; BIO4-temperature seasonality; BIO16-precipitation of the wettest quarter; BIO17-precipitation of the driest quarter; LULC2-forest trees; LULC5-crops; LULC6-flood vegetation (mixed with grass/shrub/trees/bare ground); LULC7-built up/residential areas; HFP-human footprint.

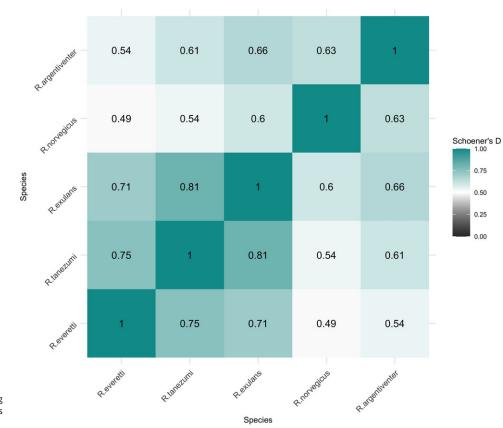


Figure 4. Habitat suitability similarity among *Rattus* species as determined by Schoener's D metric.

Rattus argentiventer

The SDM performance for *R. argentiventer* (N = 29) was poor $(AUC = 0.63 \pm 0.04; TSS = 0.39 \pm 0.04)$ (Figure 2). The model predicts that *R. argentiventer* is likely suitable in most lowland areas in a few regions of Luzon island, including Palawan and Mindoro, Western Visayas, and several regions in Mindanao

island (Figure 3-E). The environmental variables influencing the habitat suitability of this species were mean diurnal temperature range (BIO2), temperature seasonality (BIO4), precipitation of the driest quarter (BIO17), forest (LULC2), agricultural crops (LULC5), and cumulative human pressure on the environment (HFP) (Table 1). Similar with *R. norvegicus*, the *R. argentiventer*

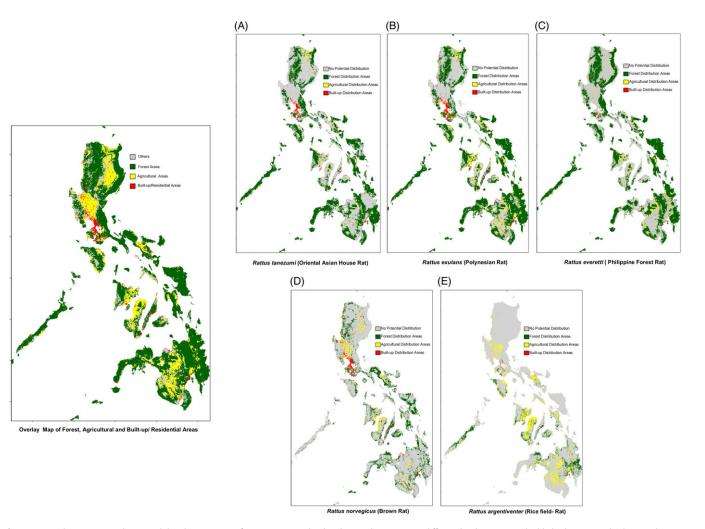


Figure 5. Land cover map and potential distribution maps of *Rattus* species. The distributional areas across different land cover types highlight the potential risk areas that may be infested by invasive species (*R. tanezumi, R. exulans, R. norvegicus,* and *R. argentiventer*), while also indicating areas that may be more favourable for native species (*R. everetti*). *Note*: The land cover map is derived from ESRI 2021 global-scale data and may exhibit discrepancies in land cover details at micro or finer scales.

exhibits a low degree of similarity in habitat suitability with the other *Rattus* species (Figure 4). The response pattern of *R. argentiventer* to the environmental variables is detailed in Supplemental Figure S6.

Potential infestation areas of Rattus species at macro-scale level

Figure 5-A indicates extensive forested regions across multiple islands are potentially at high risk for *R. tanezumi* infestation. Also, the species seems more likely to increase in numbers within agricultural areas of lower density compared to densely cultivated fields. Additionally, *R. tanezumi* may spread into residential and built-up areas, showing its distribution capacity in densely urbanized environments. Meanwhile, Figure 5-B indicates that *R. exulans* will likely to distribute in forested areas across various islands. Compared to *R. tanezumi*, *R. exulans* may be more likely to distribute in agricultural settings, especially in Mindanao, certain Visayan islands, and urbanized settings. Conversely, *R. everetti* may predominantly occupies extensive forest regions of the study area. The species also shows a tendency to expand in smaller-scale agricultural areas, but is not expected to spread into large, intensively farmed agricultural zones. Additionally, *R. everetti* may

potentially distribute in less disturbed human environments within built-up areas (Figure 5-C). Meanwhile, Figure 5-D demonstrates that built-up/residential environments, particularly in highly urbanized areas, are at greater risk for the distribution of the *R. norvegicus*' population. Further, this species is also potentially put at risk of infestation in prime agricultural areas. This species also potentially proliferates lowland forest areas or edges of forest area. On the other hand, *R. argentiventer* exhibits potential for infestation across diverse agricultural environments, notably showing potential distribution in Central Luzon, a region currently lacking records of this species. It is also likely to proliferate along the edges of lowland forests but is not expected to pose a risk to denser forest areas. Additionally, *R. argentiventer* may potentially infest built-up/residential environments (Figure 5-E).

Discussion

The application of SDM, specifically utilizing the MaxEnt model, has significantly enhanced our understanding of habitat suitability for five *Rattus* species on a macro-scale, which may strengthen EBRM strategies. In this study, we developed and applied a MaxEnt model, utilizing museum records to assess the potential of predictive approach-based EBRM strategies. Our analysis provided detailed information on the habitat requirements and overlap areas at a national scale, which generally aligned with knowledge from detailed field surveys. In addition, we identified potential distribution areas for these species, which may help identify high-risk areas for infestation. These results suggest that the MaxEnt model's predictive approach enables a cost-effective method for reinforcing EBRM strategies, potentially facilitating the timely and effective management of rodent populations. The subsequent discussion provides a detailed examination of how this predictive modelling approach could enhance EBRM strategies based on the findings presented.

Predicted habitat suitability and similarity of five Rattus species

In this study, the model predicted that R. tanezumi and R. exulans, two invasive Rattus species, likely to find highly suitable habitats in mountainous regions (i.e., forest area) (see Figures 3-A, B), suggesting a broad distributional range. Building on insights from various studies in the Philippines, R. exulans and R. tanezumi have been observed in secondary growth forests, lowland forests (Stuart et al. 2016, 2015, Aplin et al. 2011, Ong & Rickart 2008), and even montane forests (Balete et al. 2009). Specifically, R. exulans has been recorded at elevations up to 1,925 meters (m) (Rickart et al. 2011), while R. tanezumi's range extends from 1,495 m to 1,800 m (Rickart et al. 2011, Heaney et al. 1998). Moreover, these two Rattus species are recognized as principal pests affecting various agricultural crops (both lowland and upland) and some human settlements in the Philippines, as consistently documented by both historical and recent studies (e.g., Reginaldo et al. 2021, Stuart et al. 2016, 2015, 2012, Ong & Rickart 2008, Duque et al. 2005, Heaney et al. 1998, Fall 1977). However, the model underestimated their potential distribution across a broader range of agricultural areas, particularly in most parts of lowland agricultural settings (Figures 5-A, B). In the case of R. tanezumi, the presence and breeding biology of this species in agricultural settings are closely tied to crop phenology, specifically the developmental stages of rice crops (Stuart et al. 2015, Htwe et al. 2012). Possibly, relying solely on land cover and climatic data may not adequately capture this essential ecological driver. Additionally, the limited number of occurrence records (Stockwell & Peterson 2002) from museum collections available for this study may not adequately represent the full range this species could inhabit. This highlights the need to incorporate diverse, ecologically relevant variables and occurrence data more closely related to their distributions (Williams *et al.* 2012).

Contrary to invasive species, the model accurately identifies R. everetti, an endemic forest specialist, as unsuitable for lowland agricultural areas while indicating its high suitability across a wide range of forest habitats (see Figure 3-C). The model's predictions corroborate findings from several studies, which have recorded this species' preference for forest habitats and its typical absence from densely cultivated lowland agricultural areas (Heaney et al. 2016, Stuart et al. 2015). R. everetti has been documented thriving in a variety of forest areas up to a range of 1,605 to 1,690 meters (Rickart et al. 2011, Balete et al. 2009). Alongside the two invasive species, this study demonstrates that *R. everetti* overlaps in habitat with R. tanezumi and R. exulans, suggesting shared habitat preferences (see Figure 4). The observed moderate habitat overlap among the three species, as indicated by our findings, likely occurs in elevated mountainous or forested regions, predominantly within montane forests. This inference is based on the elevation

range at which these species have been documented. In the Philippines, montane forests are generally found at elevations ranging from 900 up to 1600 m, with some areas extending up to 2,300 m on other islands (The Field Museum c. 2024) with varying temperatures across the regions. The model predictions, aligning with the species' preference for cooler areas (see Supplemental Figures 2 to 4). The *R. everetti's* tolerance for cooler temperatures aligns to its forest habitat specialization. Conversely, R. tanezumi and R. exulans' can adapt well across climates, thriving in both tropical (Aplin et al. 2011) and temperate environments (Motokawa et al. 2022, Ricardo et al. 2020), exhibiting their broad temperature tolerance. The climatic conditions that characterized by cooler temperatures and increased rainfall, may significantly impact plant community diversity and leads to more complex forest structures of tropical regions, such as Philippines. The habitat conditions of these areas may be advantageous for many Rattus species such as these three species, offering them improved shelter, diverse food sources, and perhaps a microclimate suited to their needs, as noted by Rickart et al. (2011) and Heaney (2008).

Given the habitat suitability among these three species does not indicate complete similarity or overlap (see Figure 4), it becomes apparent that there are underlying reasons for this distinction. For example, R. tanezumi (invasive species) tends to exhibit specific microhabitat preferences in the presence of R. everetti (native species) (Stuart et al. 2016). In the absence of R. everetti, R. tanezumi utilizes a broader range of habitats, as it no longer needs to avoid areas dominated by the competitively superior R. everetti. As Stuart et al. (2016) suggested, this can be more closely associated with the significant impact of competitive pressure, such as aggression and territorial behaviour, exerted by native species on the habitat selection and resource use of invasive species. This interference competition may also be observed between R. exulans and R. everetti. Contrarily, some studies suggest that the coexistence of these three *Rattus* species could harm native rodent populations. Human-induced habitat alterations create highly disturbed environments (Salibay & Luyon 2008, Heaney et al. 2006, Heaney et al. 1998, Rickart 1993), which negatively impact and displace native species while inadvertently promoting the survival and proliferation of invasive pests (Rickart et al. 2011, Ong & Rickart 2008, Rickart et al. 2007). Considering these, it has been suggested that reducing habitat disturbances could enhance native rodent populations and effectively manage invasive Rattus species (Stuart et al. 2016, Banks et al. 2012).

On the other hand, the other two invasive Rattus species, *R. norvegicus* and *R. argentiventer*, which have fewer records in this study, are more likely predicted by the model to show preferences for lowland areas (i.e., urban areas and prime agricultural lands), as illustrated in Figure 3-D and E. This is further supported by Figure 4, which demonstrates significant dissimilarities in habitat suitability compared to the previously mentioned three species. Specifically, the *R. norvegicus*, is predicted to be highly suitable for urban areas, showing low suitability in denser agricultural areas and forested regions (see Figure 3-D). This species is known to adapt well to living alongside humans and is often found in dwellings and other buildings, especially in the main cities (Salibay & Claveria 2006). Thus, this species become a significant public health concern in populated areas (McGarry et al. 2015, Hoque & Sanchez 2008). Furthermore, several studies have observed that these species can thrive in disturbed low-forest areas and adapt to higher elevations, especially in regions influenced by farming and agroforestry (Salibay & Luyon 2008, Heaney et al. 1999, Gratz 1990, Sanchez 1985). Given this, the evidence suggests that these

species, which may exhibit adaptability to environments beyond urban areas, could also coexist with other *Rattus* species (e.g., Castillo & Paller 2018, Hoque & Sanchez 2008). However, our model likely did not fully capture this, possibly due to limited occurrence records, which might have hindered the model's ability to accurately represent the extensive habitat range these species can occupy (Stockwell & Peterson 2002).

Meanwhile, R. argentiventer which is also consider agricultural crop pest and predominantly found in the lowland agricultural areas (Aplin et al. 2003, Heaney et al. 1998) of some islands in the Philippines such as Mindanao, Visayas, and Mindoro (Htwe et al. 2012, Heaney et al. 1999, Sumangil 1990, Sanchez 1985). Among the Rattus species, R. argentiventer indicates a poor model performance (see Figure 1), mainly due to low occurrence records. Furthermore, as of the available data, R. argentiventer has not been confirmed in Northern and Central Luzon (Htwe et al. 2012, Duque et al. 2008, Stuart et al. 2008, Miller et al. 2008, Ong & Rickart 2008). The lack of documented occurrences in these regions may have also hindered the model's performance. However, despite the absence of records of this species into these regions, the model suggests that R. argentiventer may find suitable habitat in some areas within this region. The reasons for the absence of records for this species in these regions remain unclear, to the best of the author's knowledge. From an ecological perspective, the limited spread of this species across significant regions of Luzon could be due to dispersal limitations, geographical barriers and historical ecological changes. However, the most plausible primary reason appears to the relatively shorter timeframe to establish and spread compared to other nonnative Rattus species. This temporal disadvantage may likely position R. argentiventer at a competitive disadvantage, especially against species like R. tanezumi, which is the predominant agricultural rice pest in Central and Northern Luzon (Htwe et al. 2012, Duque et al. 2008). This discrepancy raises questions about the absence of records in Central and Northern Luzon, which requires further research to ascertain whether it is attributable to the ecological factors mentioned or simply a lack of detection. Understanding this difference is crucial for improving the model's performance for R. argentiventer, as described in prior studies by Vaclavik & Meentemeyer (2009), Meentemeyer et al. (2008), McPherson & Jetz (2007).

Optimizing EBRM in the Philippines through the integration of MaxEnt modelling

EBRM is designed to offer science-based solutions by enhancing our understanding of rodent diversity, behaviour, ecology, and population dynamics (Singleton et al. 2021). The concept of integrating predictive modelling, such as MaxEnt, which provides habitat-based statistical outcomes, can substantially enhance EBRM efforts, as exhibited by several studies across various species and taxa (e.g., Kriticos 2012, Hauser & McCarthy 2009). Through this approach, EBRM can be augmented with data-driven information, providing local communities with actionable knowledge to innovate and improve rodent management practices, ultimately reducing economic losses and addressing rodent population challenges more effectively. By leveraging environmental data and known occurrences, our findings provide a detailed macro-ecological information of selected Rattus species. In addition, this study identifies potential high-risk areas as illustrated in Figure 5, requiring targeted management efforts, aligning with the core objectives of EBRM.

Integrating a macro-scale habitat suitability modelling into the EBRM framework may significantly enhances the approach beyond its traditional, localized scope. For example, this approach enables agricultural sectors to strategically plan and identify areas across large geographical scales that are at high risk of potential rodent infestations, providing crucial information needed for focused intervention efforts. This valuable information can help local government units in agriculture and biosecurity develop an efficient action plan within a reasonable timeframe and budget. By directing resources and research efforts to the area's most in need or require immediate actions. The strategic insights provided by our study require regular undates of models with the latest

need or require immediate actions. The strategic insights provided by our study require regular updates of models with the latest environmental data and rodent occurrence records. This enables timely adjustments in EBRM strategies, allowing for proactive measures to address potential risks before they escalate into widespread infestations. Such an approach will not only enhance rodent management strategies in the Philippines but also serve as a guiding framework for other countries facing similar challenges with rodent populations.

Limitations and usage notes for future practical implementation

Our study is subject to several limitations that should be taken into account. In our study, we addressed the sampling bias in occurrence data by employing a widely used method: generating a density map for a bias file in MaxEnt modelling, similar to the approach in Liu et al. (2018), which enhanced model accuracy. However, this method has potential drawbacks. Smoothing occurrence distributions may unintentionally overestimate the likelihood of species presence in areas with few occurrences, suggesting higher habitat suitability than might be realistically expected (Kramer-Schadt et al. 2013). Thus, while this strategy is helpful, it requires careful consideration to avoid overgeneralizing habitat suitability estimates. Fourcade *et al.* (2014) highlight that offering a universal solution to sampling bias is challenging due to an incomplete understanding of the bias's extent and nature within data sets. Therefore, systematic data collection should be employed wherever possible as an effective means to counteract sampling bias. This approach enhances the reliability of model predictions by ensuring a uniform distribution of sampling efforts, thus eliminating the need for complex bias correction methods during model development.

The Philippines is home to an exceptional diversity of nonvolant mammals, particularly within the murine rodents ("rats and mice") group, one of the largest in mammalian diversity. However, a major limitation of our study is the sparse availability of geographical occurrence data for many of these species. This limitation alone could potentially restrict the model's capacity to fully capture the comprehensive habitat preferences of these species. According to Proosdij et al. (2016), constructing a reliable model requires a minimum of 14 occurrence records for narrowly distributed species and 25 for widespread species. In our analysis, R. everetti, considered a narrowly ranging species (forest specialist), is represented with 201 records, sufficiently surpassing the threshold for reliable model predictions. Meanwhile, to more accurately define the four Rattus invasive species' complete habitat range, we suggest acquiring additional unique occurrence data beyond what was utilized in this study. Despite its limitations, our study presents important findings that complement and build upon existing literature on the ecological preferences of the modelled species. Our study provides a thorough understanding, supported by habitat-based statistical analysis, potentially opening avenues for further reassessment of established ecological information about these species.

Geolocation records from various archival data sources offer a more comprehensive range of habitats, conditions, and temporal spans than primary data from a single researcher or team. This extensive data set enhances modelling accuracy and robustness but presents challenges in quality, consistency, and biases, requiring thorough preprocessing and validation. Conducting a thorough data validation process, mitigating bias, and integrating ecologically important variables are crucial to avoid misleading outcomes. With these considerations, researchers can leverage archival data sources for pre-modelling to identify priority areas, validate findings through field surveys, and refine models with postmodelling adjustments. This iterative approach will improve EBRM by updating methods with current species and environmental data, resulting in more effective rodent management strategies during climate and environmental changes.

For future field survey, we emphasize the significance of ongoing data collection that prioritizes both quantity and quality, aiming to comprehensively represent the diverse environments inhabited by rodent species of interest. Efforts should be made to standardize data collection methods as much as possible to ensure the full range of environmental heterogeneity within the region is captured, thereby minimizing sampling bias.

Supplementary material. To view supplementary material for this article, please visit https://doi.org/10.1017/S0266467424000208

Data availability. The occurrence data of *Rattus* species were obtained and derived from the Global Biodiversity Information Facility (GBIF) https://www.gbif.org (last accessed 5 December 2022), the Field Museum's Philippine Mammals website https://www.fieldmuseum.org/philippine_mammals/ (last accessed 3 December 2022), and the Museum of Natural History at the University of the Philippines Los Baños (UPLB-MNH). The environmental variables employed in this study are readily accessible, and the public domain resources can be found in the methodology section of this manuscript. The codes used for this study are available upon reasonable request; further inquiries can be directed to the corresponding author.

Acknowledgements. The authors extend their heartfelt appreciation and formal acknowledgment to Prof. Phillip A. Alviola, the curator for small mammals and other wildlife of University of the Philippines Los Banos-Museum of Natural History (UPLB-MNH) for generously providing essential data that greatly enhances the depth and quality of this research. The support of the Ministry of Education, Culture, Sports, Science, and Technology of Japan is highly acknowledged for providing educational assistance to the corresponding author. However, they have no involvement in the research process or the conclusions drawn. This work is independent of the academic funding source.

Authors contributions. Castillo DSC and Higa M were responsible for designing the model, analysing the results, and contributing to the manuscript's writing.

Financial support. This research received no specific grant from any funding agency, commercial, or not-for-profit sectors

Competing interests. The authors declare that they have no competing interests.

Human and animal rights and informed consent. None.

References

Aplin K, Brown P, Jacob J, Krebs C and Singleton G (2003) Field methods for rodent studies in Asia and the Indo-Pacific. ACIAR Monograph No. 100. Canberra: Australian Centre for International Agricultural Research.

Aplin KP, Suzuki H, Chinen AA, Chesser RT, Have JT, Donnellan SC, Austin J, Frost A, Gonzalez JP, Herbreteau V, Catzeflis F, Soubrier J, Fang YP,

Robins J, Matisoo-Smith E, Bastos ADS, Maryanto I, Sinaga MH, Denys C, Van Den Bussche RA, Conroy C, Rowe K and Cooper A (2011) Multiple geographic origins of commensalism and complex dispersal history of black rats. *PloS one* **6**, e26357. https://doi.org/10.1371/journal.pone.0026357

- Auffray JC, Renaud S and Claude J (2009) Rodent biodiversity in changing environments. *Kasetsart Journal (Natural Science)* **43**, 83–93.
- Balete DS, Heaney LR, Josefa Veluz M and Rickart EA (2009) Diversity patterns of small mammals in the Zambales Mts. Luzon, Philippines. *Mammalian Biology* 74, 456–466.
- Banks PB, Goumas M, Heavener SJ, Dickman CR, Stokes VL, Hughes NK, Pech RP, Byrom A, Cleary GP, Weerakoon M, Smith HC and Bytheway JP (2012) Using native rodents to control pest rodents. In Ylonen H and Singleton G (eds.), Rodent Population Ecology, Behavior and Management in the North and South Konnevesi Research Station. Finland: University of Jyväskylä, p. 13.
- Brown PR, Douangboupha B, Htwe NM, Jacob J, Mulungu L, Nguyen TMP, Singleton GR, Stuart AM and Sudermaji S (2017) Control of rodent pests in rice cultivation. In Sasaki T (ed), Achieving Sustainable Rice Cultivation. Cambridge: Burleigh Dodds Science Publishing, pp. 1–34.
- Brown PR, Singleton GR, Belmain SR, Htwe NM, Mulungu L and Mdangi M (2020) Advances in understanding rodent pests affecting cereal grains. In Maier DE (ed), Advances in Postharvest Management of Cereals and Grains. Cambridge: Burleigh Dodds Science Publishing, pp. 1–30.
- Brown PR, Tuan NP, Singleton GR, Ha PT, Hoa PT, Hue DT, Tan TQ, Van Tuat N, Jacobs J and Muller WJ (2006) Ecologically based management of rodents in the real world: applied to a mixed agroecosystem in Vietnam. *Ecological Applications* 16, 2000–2010.
- Brown PR, Yee N, Singleton GR, Kenney AJ, Htwe NM, Myint M and Aye T (2008) Farmers' knowledge, attitudes, and practices for rodent management in Myanmar. *International Journal of Pest Management* 54, 69–76.
- Byers KA, Lee MJ, Patrick DM and Himsworth CG (2019) Rats about town: a systematic review of rat movement in urban ecosystems. *Frontiers in Ecology and Evolution* 7, 13. https://doi.org/10.3389/fevo.2019.00013
- Castillo DSC and Paller VGV (2018) Occurrence of Angiostrongylus cantonensis in rodents from the rice granary of the Philippines and associated risk factors for zoonotic transmission. Journal for Parasitic Diseases 42, 350–356. https://doi.org/10.1007/s12639-018-1005-z
- Cosson J, Picardeau M, Mathilde M, Tatard C, Chaval Y, Suputtamongkol Y, Buchy P, Jittapalapong S, Herbreteau V and Morand S (2014) Epidemiology of leptospira transmitted by rodents in Southeast Asia. *PLoS Neglected Tropical Diseases* 8, e2902. https://doi.org/10.1371/journal. pntd.0002902.
- Dicko A, Lancelot R, Seck MT, Guerrini L, Sall B, Lo M, Vreysen MJB, Lefrancois T, Fonta WM, Peck SL and Bouyer J (2014) Using species distribution models to optimize vector control in the framework of the tsetse eradication campaign in Senegal. *Proceedings of the National Academy of Sciences* 111, 10149–10154. https://doi.org/10.1073/pnas.1407773111
- Dormann CF, Elith J, Bacher S, Buchmann C, Carl G, Carré GCG, García Márquez JR, Gruber B, Lafourcade B, Leitao PJ, Münkemüller T, McClean CJ, Osborne PE, Reneking B, Schröder B, Skidmore AK, Zurell D and Lautenbach S (2013) Collinearity: a review of methods to deal with it and a simulation study evaluating their performance. *Ecography* 36, 27–46. https://doi.org/10.1111/j.1600-0587.2012.07348.x
- Duque UG, Joshi RC, Martin AR and Sebastian LS (2005) Rat pest species breeding patterns in the trap barrier system plus a trap crop (TBS+TC) at the PhilRice farm: management implications. *International Rice Research Notes* 30, 26–28.
- Duque UG, Joshi RC, Singleton GR, Marquez LV, Florague MA and Sebastian LS (2008) Biology and management of rodent communities in intensive lowland irrigated rice cropping systems in Luzon Island. In Singleton GR, Joshi RC and Sebastian LS (eds.), Philippine Rats Ecology and Management. Science City of Muñoz, Nueva Ecija: Philippine Rice Research Institute (PhilRice), pp. 57–65.
- Elith J, Graham CH, Anderson RP, Dudik M, Ferrier S, Guisan A, Hijmans RJ, Huettman F, Leathwick JR, Lehmann A, Li J, Lohmann LG, Loiselle BA, Manion G, Mortiz C, Nakamura M, Nakazawa Y, Overton JMM, Peterson AT, Phillips SJ, Richardson K, Scachetti-Pereira R,

Schapire RE, Soberón J, Williams S, Wisz MS and Zimmermann NE (2006) Novel methods improve the prediction of species distributions from occurrence data. *Ecography* **29**, 129–151.

- Elith J, Kearney M and Phillips SJ (2010) The art of modelling range-shifting species. Methods in Ecology and Evolution 1, 330–342.
- Elith J, Phillips SJ, Hastie T, Dudik M, Chee YE and Yates CJ (2011) A statistical explanation of Maxent for ecologists. *Diversity and Distributions* 17, 43–57. https://doi.org/10.1111/j.1472-4642.2010.00725.x
- ESRI (2021) An annual 10-meter resolution map of Earth's land surface from 2017–2021. https://livingatlas.arcgis.com/landcover/. Accessed 25 January 2022.
- Fall MW (1977) *Rodents in Tropical Rice.* University of the Philippines at Los Banos. Technical Bulletin No. 36.
- Fick SE and Hijmans RJ (2017) Worldclim 2: new 1-km spatial resolution climate surfaces for global land area. *International Journal of Climatology* 37, 4302–4315. https://doi.org/10.1002/joc.5086
- Fithian W and Hastie T (2013) Finite-sample equivalence in statistical models for presence-only data. *The Annals of Applied Statistics* 7, 1917–1939. https:// doi.org/10.1214/13-AOAS667
- Fourcade Y, Engler JO, Rödder D and Secondi J (2014) Mapping species distributions with Maxent using a geographically biased sample of presence data: a performance assessment of methods for correcting sampling bias. *PLoS ONE* 9, e97122. https://doi.org/10.1371/journal.pone.0097122
- Gratz NG (1990) Societal impact of rodents in rice agriculture. In Quick GR (ed.), Rodents and Rice: Report and Proceedings of an Expert Panel Meeting on Rice Rodent Control, Los Banos, Philippines: International Rice Research Institute (IRRI). pp. 17–26.
- Gutiérrez AP, Ponti L and Dalton DA (2016) Analysis of the invasiveness of spotted wing drosophila (*Drosophila suzukii*) in North America, Europe, and the Mediterranean basin. *Biological Invasions* 18, 3647–3663. https://doi.org/ 10.1007/s10530-016-1255-6
- Halvorsen R, Mazzoni S, Bryn A and Bakkestuen V (2015) Opportunities for improved distribution modelling practice via a strict maximum likelihood interpretation of MaxEnt. *Ecography* 38, 172–183.
- Hauser CE and McCarthy MA (2009) Streamlining 'search and destroy': cost-effective surveillance for invasive species management. *Ecology Letters* 12, 683–692.
- Heaney LR (2004) Conservation biogeography in an oceanic archipelago. In Lomolino MV and Heaney LR (eds.), Frontiers of Biogeography. New Directions in the Geography of Nature. Sunderland, MA: Sinauer Associates, Inc., pp. 345–360.
- Heaney LR (2008) Small mammal diversity along elevational gradients in the Philippines: an assessment of patterns and hypotheses. *Global Ecology and Biogeography* 10, 15–39. https://doi.org/10.1046/j.1466-822x.2001.00227.x
- Heaney LR, Balete DS, Dolar L, Alcala AC, Dans A, Gonzales AC, Ingle I, Lepiten M, Oliver W, Rickart EA, Tabaranza Jr BR and Utzurrum RCB (1998) A synopsis of the Mammalian fauna of the Philippine Islands. *Fieldiana Zoology New Series* 88, 1–61.
- Heaney LR, Balete DS and Rickart EA (2016) The Mammals of Luzon Island: Biogeography and Natural History of a Philippine Fauna. Baltimore, MD: Johns Hopkins University Press.
- Heaney LR, Balete DS, Rickart EA, Utzurrum RCB and Gonzales PC (1999) Mammalian diversity on Mount Isarog, a threatened center of endemism on Southern Island, Philippines. *Fieldiana Zoolology New Series* 95, 1–58.
- Heaney LR, Dolar ML, Balete DS, Esselstyn JA, Rickart EA and Sedlock JL (2010) A synopsis of the mammalian fauna of the Philippine Islands. The Field Museum of Natural History in cooperation with The Philippine Department of Environment and Natural Resources, Protected Areas and Wildlife Bureau. Retrieved from https://www.fieldmuseum.org/synopsis-ofphilippine-mammals. Accessed 3 December 2022.
- Heaney LR, Tabaranza Jr BR, Balete DS and Rigertas N (2006) Synopsis and biogeography of the mammals of Camiguin Island, Philippines. *Fieldiana Zoology* 106, 28–48.
- Herawati NA and Purnawan T (2019) Implementation of integrated ecologically based rodent management and its effectiveness to protect farmers irrigated rice crop in Karawang, West Java-Indonesia. In Prasedya ES and Martyasari WR (eds.), The AIP Conference Proceedings. Lombok: AIP Publishing LLC, p. 040004.

- Hoque MM and Sanchez FF (2008) Development of rodent management in the Philippines from 1968 to 1988. In Joshi RC, Singleton GR and Sebastian LS (eds.), *Philippine Rats Ecology and Management*. Science City of Muñoz, Nueva Ecija: Philippine Rice Research Institute (PhilRice). pp. 101–116.
- Htwe NM, Singleton GR, Hinds LA, Propper CR and Sluydts V (2012) Breeding ecology of rice field rats, *Rattus argentiventer* and *R. tanezumi* in lowland irrigated rice systems in the Philippines. *Agriculture, Ecosystems & Environment* 161, 39–45.
- **IUCN** (2022) The IUCN Red List of Threatened Species. Version 2022-2. https://www.iucnredlist.org. Accessed on 8 November 2023.
- Jäkel T, Mouaxengcha K, Nuber U and Douangboupha B (2017) Integrated rodent management in outbreak-prone upland rice growing areas of northern Laos. Crop Protection 79, 34–42.
- Jones CR, Lorica RP, Villegas JM, Ramal AF, Horgan FG, Singleton GR and Stuart AM (2017) The stadium effect: rodent damage patterns in rice fields explored using giving-up densities. *Integrative Zoology* 12, 438–445.
- Kaky E, Nolan V, Alatawi A and Gilbert F (2020) A comparison between ensemble and Maxent species distribution modelling approaches for conservation: a case study with Egyptian medicinal plants. *Ecological Informatics* 60, 101150. https://doi.org/10.1016/j.ecoinfo.2020.101150.
- Keesing F and Ostfeld RS (2021) Impacts of biodiversity and biodiversity loss on zoonotic diseases. Proceedings of the National Academy of Sciences 118, e2023540118. https://doi.org/10.1073/pnas.2023540118.
- Khan AM, Li Q, Saqib Z, Khan N, Habib T, Khalid N, Majeed M and Tariq A (2022) Maxent modelling and impact of climate change on habitat suitability variations of economically important chilgoza pine (*Pinus gerardiana* wall) in South Asia. *Forests* 13, 715. https://doi.org/10.3390/f13050715
- Kramer-Schadt S, Niedballa J, Pilgrim JD, Schröder B, Lindenborn J, Reinfelder V, Stillfried M, Heckmann I, Scharf AK, Augeri DM, Cheyne SM, Hearn AJ, Ross J, Macdonald DW, Mathai J, Eaton J, Marshall AJ, Semiadi G, Rustam R, Bernard H, Alfred R, Samejima H, Duckworth JW, Breitenmoser-Wuersten C, Belant JL, Hofer H and Wilting A (2013) The importance of correcting for sampling bias in MaxEnt species distribution models. Diversity and Distribution 19, 1366–1379.
- Krebs C (2014) Rodent biology and management. Integrative Zoology 9, 229–230.
- Kriticos DJ (2012) Regional climate-matching to estimate current and future sources of biosecurity threats. *Biological Invasions* 14, 1533–1544. https:// doi.org/10.1007/s10530-011-0033-8
- Kuloba MB, Gils VH, Duren VI, Muya MS and Ngene MS (2015) Modeling Cheetah Acinonyx jubatus fundamental niche in Kenya. International Journal of Environmental Monitoring and Analysis 3, 317–330. https://doi. org/10.11648/j.ijema.20150305.22
- Liu B, Gao X, Ma J, Jiao Z, Xiao J and Wang, H (2018) Influence of host and environmental factors on the distribution of the Japanese Encephalitis vector *Culex tritaeniorhynchus* in China. *International Journal of Environmental Research and Public Health* 15, 1848. https://doi.org/10.3390/ijerph15 091848
- Lorica RP, Singleton GR, Stuart AM and Belmain SR (2020) Rodent damage to rice crops is not affected by the water-saving technique, alternate wetting and drying. *Journal of Pest Science* **93**, 1431–1442.
- Lorica RP, Stuart AM, Singleton GR, Sudarmaji and Belmain SR (2022) Optimizing the capture of neophobic rice field rats in lowland Asian rice ecosystems. *Pest Management Science* 78, 4252–4260. https://doi.org/ 10.1002/ps.7043
- Makundi RH and Massawe AW (2011) Ecologically based rodent management in Africa: potential and challenges. *Wildlife Research* 38, 588–595.
- McGarry JW, Higgins A, White NG, Pounder KC and Hetzel U (2015) Zoonotic helminths of urban brown rats (*Rattus norvegicus*) in the UK: neglected public health considerations? *Zoonoses Public Health* **62**, 44–52. https://doi.org/10.1111/zph.12116
- McPherson JM and Jetz W (2007) Effects of species' ecology on the accuracy of distribution models. *Ecography* 30, 135–151. https://doi.org/10.1111/j.0906-7590.2007.04823.x
- Meentemeyer RK, Anacker B, Mark W and Rizzo DM (2008) Early detection of emerging forest disease using dispersal estimation and ecological niche modeling. *Ecological Applications* 18, 377–390. https://doi.org/10.1890/07-1150.1

- Meerburg B, Singleton GR and Kijlstra A (2009) Rodent-borne diseases and their risks for public health. *Critic Reviews in Microbiology* **35**, 221–270. https://doi.org/10.1080/10408410902989837
- Mendoza MV and Rivera WL (2019) Identification of Leptospira spp. from environmental sources in areas with high human leptospirosis incidence in the Philippines. Pathogens and Global Health 113, 109–116. https://doi.org/ 10.1080/20477724.2019.1607460
- Merow C, Allen JM, Lammens MA and Silander Jr. JA (2016) Improving niche and range estimates with Maxent and point process models by integrating spatially explicit information. *Global Ecology and Biogeography* 25, 1022–1036. https://doi.org/10.1111/geb.12453
- Merow C, Smith MJ and Silander JA (2013) A practical guide to MaxEnt for modeling species' distributions: what it does, and why inputs and settings matter. *Ecography* 36, 1058–1069. https://doi.org/10.1111/j.1600-0587.2013. 07872.x
- Miller RW, Stuart AM, Joshi RC, Banks PB and Singleton GR (2008) Biology and management of rodent communities in complex agroecosystems-rice terraces. In Joshi RC, Singleton GR and Sebastian LS (eds.), Philippine Rats: Ecology and Management. Science City of Muñoz, Nueva Ecija, Philippines: Philippine Rice Research Institute, pp. 101–116.
- Morand A, Bordes F, Blasdell K, Pilosof S, Cornu JF, Chaisiri K, Chaval Y, Cosson JF, Claude J, Feyfant T, Herbreteau V, Dupuy S and Tran A (2015) Assessing the distribution of disease-bearing rodents in human-modified tropical landscape. *Journal of Applied Ecology* 53, 784–794. https://doi.org/ 10.1111/1365-2664.12414
- Motokawa M, Makino T, Yato TO, Okabe S, Shiroma T, Toyama M and Ota H (2022) First record of Lineage IV of *Rattus tanezumi* (Rodentia: Muridae) from the southern Ryukyus, Japan. *Mammal Study* 47, 205–212. https://doi.org/10.3106/ms2022-0001
- Moua Y, Roux E, Seyler F and Briolant S (2020) Correcting the effect of sampling bias in species modeling- A new method in the case of a low number of presence data. *Ecological Informatics* 57, 101086. https://doi.org/ 10.1016/j.ecoinf.2020.101086
- Musser GG and Carleton MD (2005) Superfamily Muroidea. In Wilson DE and Reeder DM (eds.), Mammal Species of the World: A Taxonomic and Geographic Reference. Baltimore: The Johns Hopkins University Press, p. 2142.
- Nguyen A, Minh L, Hung P and Duyen V (2019) Modeling the red-shanked douc (*Pygathrix nemaeus*) distribution in Vietnam using maxent. *VNU Journal of Science Earth and Environmental Sciences* **35**, 61–71. https://doi.o rg/10.25073/2588-1094/vnuees.4390
- **Ong PS and Rickart EA** (2008) *Ecology of native and pest rodents in the Philippines.* In Joshi RC, Singleton GR and Sebastian LS (eds.), *Philippine Rats: Ecology and Management.* Science City of Muñoz, Nueva Ecija, *Philippines: Philippine Rice Research Institute, pp. 101–116.*
- Palis FG, Singleton GR and Flor RJ (2008) Humans outsmarting rodents: adoption and impact of ecologically based rodent management in Asia. In Singleton GR, Joshi RC and Sebastian LS (eds.), Philippine Rats: Ecology and Management. Science City of Muñoz, Nueva Ecija: Philippine Rice Research Institute, pp. 127–141.
- Papeş M and Gaubert P (2007) Modelling ecological niches from low numbers of occurrences: assessment of the conservation status of poorly known viverrids (Mammalia, carnivora) across two continents. *Diversity* and Distributions 13, 890–902. https://doi.org/10.1111/j.1472-4642.2007. 00392.x
- Pearson R, Dawson TP and Liu C (2004) Modelling species distributions in Britain: a hierarchical integration of climate and land-cover data. *Ecography* 27, 285–298. https://doi.org/10.1111/j.0906-7590.2004.03740.x
- Pearson R, Raxworthy C, Nakamura M and Peterson A (2007) Original article: predicting species distributions from small numbers of occurrence records: a test case using cryptic geckos in Madagascar. *Journal of Biogeography* 34, 102–117. https://doi.org/10.1111/j.1365-2699.2006.01594.x
- Phillips SJ, Anderson RP and Schapire RE (2006) Maximum entropy modeling of species geographic distributions. *Ecological Modelling* 190, 231–259. https://doi.org/10.1016/j.ecolmodel.2005.03.026
- Pramanik M, Paudel U, Mondal B, Chakraborti S and Deb P (2018) Predicting climate change impacts on the distribution of the threatened Garcinia indica in the Western Ghats, India. *Climate Risk Management* 19, 94–105. https://doi.org/10.1016/j.crm.2017.11.002

- Proosdij AV, Sosef M, Wieringa JJ and Raes N (2016) Minimum required number of specimen records to develop accurate species distribution models. *Ecography* 39, 542–552. https://doi.org/10.1111/ecog.01509
- QGIS.org (2021) QGIS Geographic Information System. Open Source Geospatial Foundation Project. http://qgis.org
- Qin Y, Zhang Y, Clarke AR, Zhao Z and Li Z (2021) Including host availability and climate change impacts on the global risk area of *Carpomya pardalina* (Diptera: tephritidae). *Frontiers in Ecology and Evolution* **9**, 724441. https:// doi.org/10.3389/fevo.2021.724441
- R Core Team (2021) *R: A language and Environment for Statistical Computing.* Vienna, Austria: R Foundation for Statistical Computing. http://www.R-pro ject.org/. Accessed 15 December 2021.
- Reginaldo AA, Ong PS and Heaney LR (2021) A report on the small mammals in mixed-used urbanized habitats in the Southern Central Cordillera, Northern Luzon. *Journal of the Philippine-Americal Academy of Science and Engineering* 14, 282–290.
- Ricardo H, Wilson DJ and Wehi PM (2020) Kiore (*Rattus exulans*) distribution and relative abundance on a small highly modified island. *New Zealand Journal of Zoology* 47, 350–359. https://doi.org/10.1080/ 03014223.2020.1785515
- Rickart EA (1993) Diversity patterns of mammals along elevational and disturbance gradients in the Philippines: implications for conservation. *Asia Life Science* 2, 251–260.
- Rickart EA, Balete DS and Heaney LR (2007) Habitat disturbance and the ecology of small mammals in the Philippines. *Journal of Environmental Science and Management* 10, 34–41.
- Rickart EA, Heaney LR, Balete DS and Tabaranza Jr BR (2011) Small mammal diversity along an elevational gradient in northern Luzon, Philippines. *Mammalian Biology* 76, 12–21. https://doi.org/10.1016/j.ma mbio.2010.01.006
- Rickart EA, Heaney LR and Utzurrum RB (1993) The distribution and ecology of mammals on Leyte, Biliran and Maripipi Islands, Philippines. *Fieldiana Zoology New Series* **72**, 1–62.
- Robinson HC and Kloss CB (1916) Preliminary diagnoses of some new species and subspecies of mammals and birds obtained in Korinchi, West Sumatra, Feb-June 1914. *Journal of Straits Branch of the Royal Asiatic Society* **73**, 269–278.
- Russell J and McClelland P (2022) Rattus norvegicus (brown rat). CABI Compendium. CABI. https//doi.org/10.1079/cabicompendium.46829
- Salibay CC and Claveria FG (2006) Toxoplasma gondii infection in Philippine Rattus spp. confirmed through bioassay in Mus musculus. Veterinaski Arhiv 76, 351–361.
- Salibay CC and Luyon HAV (2008) Distribution of native and non-native rats (*Rattus* sp.) along and elevational gradient in a tropical rainforest of Southern Luzon, Philippines. *Society for Tropical Ecology* 14, 129–136.
- Salmerón R, García CB and García J (2021) A guide to using the R package multiColl for detecting multicollinearity. *Computer Economics* 57, 529–536.
- Sanchez FF (1985) Rodent biology and control: with special reference to the Philippines ed. *Books.* 8. https://www.ukdr.uplb.edu.ph/books/8
- Schoener TW (1968) The Anolis lizards of Bimini: resource partitioning in a complex fauna. *Ecology* 49, 704–726.
- Shiels AB, Pitt WC, Sugihara RT and Witmer GW (2014) Biology and impacts of Pacific Island invasive species. 11. *Rattus*, the Black Rat (Rodentia: Muridae). USDA National Wildlife Research Center – Staff Publications. 1404. https://digitalcommons.unl.edu/icwdm_usdanwrc/1404
- Silva JV and Ramisch JJ (2018) Whose gap counts? The role of yield gap analysis within a development-oriented agronomy. *Experimental Agriculture* 55, 311–338. https://doi.org/10.1017/s0014479718000236
- Singleton GR (1997) Integrated management of rodents: a Southeast Asian and Australian perspective. *Belgian Journal of Zoology* 127, 157–169.
- Singleton GR (2003) Impacts of rodents on rice production in Asia. IRRI Discussion Paper Series No. 45, 30.
- Singleton GR, Belmain S, Brown PR, Aplin K and Htwe NM (2010) Impacts of rodent outbreaks on food security in Asia. Wildlife Research 37, 355–359.
- Singleton GR, Brown, PR, Jacob J, Aplin KP and Sudarmaji (2007) Unwanted and unintended effects of culling: a case for ecologically-based rodent management. *Integrative Zoolology* 2, 247–259.

- Singleton GR, Lorica RP, Htwe NM and Stuart AM (2021) Rodent management and cereal production in Asia: balancing food security and conservation. *Pest Management Science* 77, 4249–4261. https://doi.org/10. 10002/ps.6462
- Stockwell DRB and Peterson AT (2002) Effects of sample size on accuracy of species distribution models. *Ecological Modelling* 148, 1–13.
- Stuart AM, Prescott CV and Singleton GR (2008) Biology and management of Rodent communities in complex agro-ecosystems lowland. In Joshi RC, Singleton GR and Sebastian LS (eds.), Philippine Rats: Ecology and Management. Science City of Muñoz, Nueva Ecija, Philippines: Philippine Rice Research Institute, pp. 101–116.
- Stuart AM, Prescott CV and Singleton GR (2012) Natal nest locations of the Asian house rat (*Rattus tanezumi*) in lowland rice-coconut cropping systems: a coconut penthouse or rice bunds with water frontage? *Wildlife Research* 39, 496–502.
- Stuart AM, Prescott CV and Singleton GR (2016) Can a native rodent species limit the invasive potential of a nonnative rodent species in tropical agroforest habitats? *Pest Management Science* 72, 1168–1177. ISSN 1526-4998. https://doi.org/10.1002/ps.4095
- Stuart AM, Singleton GR and Prescott CV (2015) Population ecology of the Asian house rat (*Rattus tanezumi*) in complex lowland agroecosystems in The Philippines. Wildlife Research 42, 165–175.
- Stuecker MF, Tigchelaar M and Kantar MB (2018) Climate variability impacts on rice production in the Philippines. *Plos One* 13, e0201426. https://doi.org/ 10.1371/journal.pone.0201426
- Sumangil JP (1990) Control of Ricefield Rats in the Philippines. Rodents and Rice. Philippines: International Rice Research Institute (IRRI).
- Syahputri DAA and Priyambodo S (2020) Flavor ingredients in the rodenticide formulation to improve consumption rate and mortality of house rat (*Rattus tanezumi* L.). IOP Conference Series: Earth and Environmental Science. https://doi.org/10.1088/1755-1315/468/1/012005
- Tang X, Yuan Y, Li X and Zhang J (2021) Maximum entropy modeling to predict the impact of climate change on pine wilt disease in China. Frontiers in Plant Science 12, 652500. https://doi.org/10.3389/fpls. 2021.652500
- The Field Museum (c. 2024) Montane Forest. https://philippines.fieldmuseu m.org/natural-history/narrative/4087. Accessed 25 March 2024
- Tristiani H, Murakami O and Watanabe H (2003) Ranging and nesting behavior of the ricefield Rat *Rattus argentiventer* (Rodentia: Muridae) in West Java, Indonesia. *Journal of Mammalogy* 84, 1228–1236.
- Vaclavik T and Meentemeyer RK (2009) Invasive species distribution modeling (iSDM): are absence data and dispersal constrains needed to predict actual distributions? *Ecological Modelling* 220, 3248–3258.

- Velazco SJE, Rose MB, de Andrade AFA, Minoli I and Franklin, J (2022) FLEXSDM: an R package for supporting a comprehensive and flexible species distribution modeling workflow. *Methods in Ecology and Evolution* 13, 1661–1669. https://doi.org/10.1111/2041-210X.13874
- Venter O, Sanderson EW, Magrach A, Allan JR, Beher J, Jones KR, Possingham HP, Laurance WF, Wood P, Fekete BM, Levy MA and Watson JE (2018) Last of the Wild Project, Version 3 (LWP-3): 2009 Human Footprint, Release. Palisades, New York: NASA Socio-economic Data and Applications Center (SEDAC). https://doi.org/10.7927/H46T0JQ4
- Villanueva SY, Saito M, Baterna RA, Estrada CA, Rivera AK, Dato MC, Zamora PR, Segawa T, Cavinta LL, Fukui T, Masuzawa T, Yanagihara Y, Gloriani NG and Yoshida S (2014) Leptospira-rat-human relationship in Luzon, Philippines. *Microbes and Infection* 16, 902–910. https://doi.org/10. 1016/j.micinf.2014.07.001
- Vollering J, Halvorsen R and Mazzoni S (2019) The MIAmaxent R package: variable transformation and model selection for species distribution models. *Ecology and Evolution* 9, 12051–12068. https://doi.o rg/10.1002/ece3.5654
- Wei W, Peng W, Liu X, He G and Cai Y (2022) Spatiotemporal dynamics and factors driving the distributions of pine wilt disease-damaged forests in China. Forests 13, 261. https://doi.org/10.3390/f13020261
- Wieczorek J, Guo Q and Hijmans R (2004) The point-radius method for georeferencing locality descriptions and calculating associated uncertainty. *International Journal of Geographical Information Science* 18, 745–767. https://doi.org/10.1080/13658810412331280211
- Williams K, Belbin L, Austin M, Stein J and Ferrier S (2012) Which environmental variables should I use in my biodiversity model? *International Journal of Geographical Information Science* 26, 2009–2047. https://doi.org/ 10.1080/13658816.2012.698015
- Wondifraw BT, Tamene MY and Simegn AB (2021) Assessment of crop damage by rodent pests from experimental barley crop fields in Farta District, South Gondar, Ethiopia. PLoS ONE 16, e0255372. https://doi.org/ 10.1371/journal.pone.0255372
- Zapico F, Dizon JT, Fernando ES, Borromeo TH, McNally KL and Hernández JM (2020) Upland rice: cultural keystone species in a Philippine traditional agroecosystem. *Asian Journal of Agriculture and Development* 17, 93–105. https://doi.org/10.37801/ajad2020.17.2.6
- Zizka A, Silvestro D, Andermann T, Azevedo J, Ritter CD, Edler D, Farooq H, Herdean A, Ariza M, Scharn R, Svantesson S, Wengstrom N, Zizka V and Antonelli A (2019) CoordinateCleaner: standardized cleaning of occurrence records from biological collection databases. *Methods in Ecology* and Evolution 10, 744–751. https://doi.org/10.1111/2041-210X.13152