Research Article



The structural transformation of Ollantaytambo's Inka ecology under Spanish rule

R. Alexander Hunter^{*} 🕩

Institute for Environment and Society, Brown University, Providence, USA * Author for correspondence ☞ raymond_hunter@brown.edu



At Ollantaytambo, in the Cusco region of Peru, the Inka (c. AD 1400–1532) built an elaborate anthropogenic landscape to facilitate intensive agriculture. After the 1532 Spanish invasion of the region, this landscape was reshaped by the introduction of new plants and animals, colonial landmanagement practices and demographic transformations. Here, the author employs botanical data from a derelict Inka-era reservoir to evaluate the timing and character of colonial transformations, to the local agroecology. These transformations, they argue, tended towards agricultural deintensification, but this process did not begin until decades after the Spanish invasion.

Keywords: South America, Peru, Andes, Spanish colonialism, environmental colonialism, agricultural deintensification

Introduction

In recent decades, researchers have challenged depictions of the 1532 Spanish invasion and subsequent colonisation of the Andes that emphasise sudden rupture and immediate totalising change (e.g. Lamana 2008; Bray 2019; VanValkenburgh 2019). This scholarship demonstrates that the creation of Spanish sovereignty was an extended process (e.g. Covey 2020), reveals how Andean people resisted Spanish impositions and incorporated Spanish material culture into long-standing practices (e.g. Norman 2019; Hu 2022), and tracks how pre-Hispanic Inka rule shaped subsequent Spanish interventions (e.g. Wernke 2013). This work shows that understanding the consequences of the Spanish invasion requires attending to the complexity and contingency of colonial rule, including the political underpinnings of socioenvironmental continuity and transformation. In this article, I examine the

Received: 9 February 2024; Revised: 28 May 2024; Accepted: 3 July 2024

[©] The Author(s), 2024. Published by Cambridge University Press on behalf of Antiquity Publications Ltd. This is an Open Access article, distributed under the terms of the Creative Commons Attribution licence (https://creativecommons.org/licenses/by/4.0/), which permits unrestricted re-use, distribution, and reproduction in any medium, provided the original work is properly cited.

consequences of Spanish colonialism in the Andes by querying ecological changes at Ollantaytambo, in the Cusco region of Peru. My approach follows scholars who emphasise that colonialism is an enduring structural imposition (e.g. Wolfe 2006; Dedrick *et al.* 2023), archaeologists who examine the persistent ecological consequences of colonial and imperial rule (e.g. Langlie 2018; Morrison 2018; Rosenzweig & Marston 2018), and researchers who highlight the ways in which Andean landscapes and ecologies shape the social practice of agriculture and the political constellations through which land is managed (Zimmerer 1991; Erickson 2006; Wernke 2013; Grant & Lane 2018; Hunter & Huamán Mesía 2023). For the latter group of scholars, the non-human environment shapes human action, even as it is also recursively constituted through practices such as agricultural labour; as such, landscapes and ecologies are shaped by sociopolitical communities who are responsive to broader political changes, including colonialism. I bring these perspectives together to query the timing and form of lasting structural changes to agroecology at Ollantaytambo following the Spanish conquest. Clarifying these processes elucidates the specific social processes through which colonial rule worked lasting ecological change in the region.

Ollantaytambo is one of a string of archaeological sites arrayed along the Urubamba River that were royal estates of the Inka Empire (*c*. AD 1400–1532, see Figure 1). These estates were the personal possessions of individual Inka rulers. They included opulent palaces, pleasure gardens, elaborate waterworks, game preserves and sprawling agricultural complexes (Niles 1999; D'Altroy 2018; Quave 2018). As at other estates, the Inka built a dramatic anthropogenic landscape of terraces and walled fields at Ollantaytambo to generate the yields of maize, tubers and other crops that undergirded imperial authority (Kosiba 2018). Spanish rule—and attendant changes in the administration of land, the introduction of new flora and

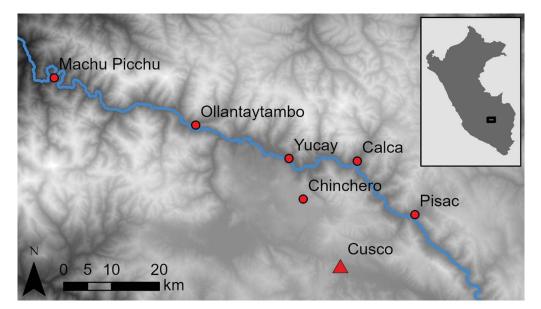


Figure 1. Inset) map of Peru; main map) Urubamba Valley region of Cusco, indicating locations of select Inka royal estates along the Urubamba River (figure by author).

fauna, new tributary and labour demands, and the creation of a new colonial political economy oriented around the extraction of tribute—produced both incremental and sudden shifts in the region's ecology. Yet, even as the Inka-built landscape was clearly reshaped under Spanish rule, it is not immediately obvious when practices of land use changed at Ollantaytambo, nor how social and governmental shifts reverberated through the local agricultural landscape. How did the sudden interruption of Inka rule, the availability of new plants and animals, and the institution of new modes of labour organisation (i.e. colonial conscription) change how people living around the estate used and maintained Ollantaytambo's terrace system? When did these changes initiate structural transformations within that agrarian system? What social processes prompted those shifts in land management?

In this article, I draw on data from excavations at a derelict Inka-era reservoir, in conjunction with published palaeoenvironmental data and archival research, to consider these questions. These data indicate significant regional agricultural deintensification at Ollantaytambo around the close of the sixteenth century AD. I conclude by discussing factors that likely contributed to this deintensification.

The Inka estate at Ollantaytambo

The core of the Ollantaytambo Inka estate is a palace and temple complex at the confluence of the Patacancha and Urubamba rivers (Protzen 1992). Inka-built fields radiate out from this complex through those valleys and onto adjacent terraced hillsides (Figure 2); colonial-era land claims and the distribution of Inka-era sites suggest an area stretching from Pachar in the east to Sillque in the west, and from the Sondor Valley in the south to Markaqocha in the north, was associated with the estate (Kosiba & Hunter 2017; Hunter 2021; see Figure 3). Analysis of agricultural land in the region demonstrates that many of the estate's fields were planned and built as part of a cohesive agricultural system (Kosiba 2015, 2018). Inka workers terraced hundreds of hectares, and protected those fields with kilometres of retaining walls that channelled the Urubamba and Patacancha rivers. Many of these fields were articulated via elaborate extended canal networks; such fields were managed together to ensure the appropriate distribution of water, nutrients and labour required to make the land productive (Kosiba 2018).

At Ollantaytambo, the form of the agricultural system structures agricultural practices. Terrace fields retain solar energy and shed frost, modulate the flow of water and level planting surfaces, thereby shaping planting sequences and the seasonal allocation of labour. At the same time, this agricultural system requires constant maintenance and upkeep—activities that demand regional co-ordination and supra-local political organisation. Thus, the intensification of production at Ollantaytambo under Inka rule created an elaborate environmental structure that required regional co-ordination to facilitate day-to-day agricultural practices (i.e. planting and irrigation schedules), routine maintenance of canals and terraces, and repair of acute damage to those infrastructures. Within an ideological system that predicated political authority on the ability to provide, the Inka reinforced their claims to power over people and land by managing these processes (Kosiba 2018). Indeed, fields, buildings and other infrastructures were located within the region to reinforce and naturalise social distinctions



Figure 2. Drone photo of Inka-built walled fields and terraces emanating from Ollantaytambo's urban core and lining the Urubamba River (figure by author).

between Inka elites and their subjects (Kosiba & Bauer 2013). How, then, was this landscape transformed when Spanish colonial rule replaced Inka governance?

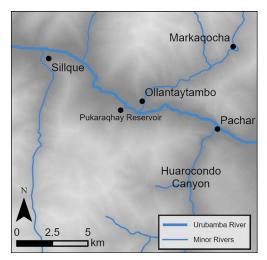


Figure 3. The Ollantaytambo region (figure by author).

Colonial transformation of the Ollantaytambo terrace system

To understand how the shift from Inka to Spanish Colonial governance reverberated through Ollantaytambo's agricultural system, I turn to stratigraphic and sedimentary evidence from an Inka-era reservoir within a field complex on the southern hillside of the Urubamba Valley. The Pukaraqhay reservoir is the terminus of a defunct 15km canal system that originates in a high-altitude plain, circumnavigates a steep mountain and descends from west to east along the

southern wall of the Urubamba Valley (Figure 4). Along this trajectory, the canal passes through multiple archaeological sites dating to the Inka and pre-Inka periods and above numerous terrace complexes arrayed on the hillside of the Kachiqhata region. When in use, the canal—and associated reservoirs, including Pukaraqhay—required regular maintenance and cleaning to remove accumulated silt. These activities demanded co-ordination between farmers arrayed along the length of canal, connecting people who lived and worked in distinct communities. When this maintenance stopped, the canal continued to deposit sediment in the reservoir until it too ceased to function. Thus, excavating in reservoir sediments is, in effect, to explore the process of infrastructural dereliction on the southern hillside of the Urubamba Valley.

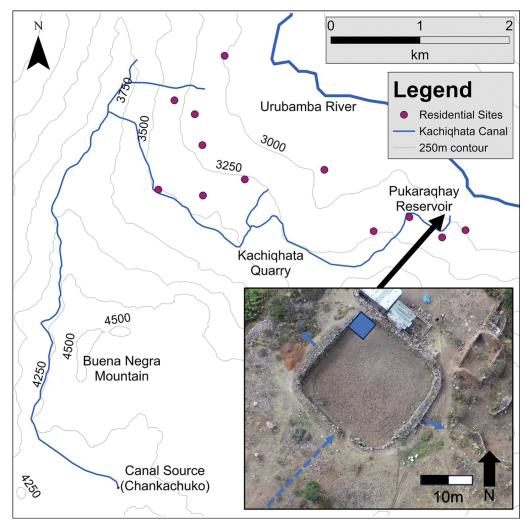


Figure 4. Kachiqhata canal trajectory from the source in the Chankuchuko plain to the Pukaraqhay reservoir. Inset: drone photo of the reservoir showing water inflow and outflow directions (blue arrows) and excavation location (blue square) (figure by author).

Excavations in the Pukaraqhay reservoir were conducted in collaboration with local landowners and the Asociación de Productores Agrícolas de Simapuqio, an agrarian co-operative that manages nearby fields. A 2 × 2m unit was placed in the corner of the reservoir opposite the intake, where sediments were least likely to be perturbed as they settled. This unit was excavated in 50mm arbitrary increments. Excavators collected all cultural and organic material encountered during excavations, as well as 6l bulk soil samples for macroremain analysis and separate 250ml sedimentary samples for pollen analysis (following Bryant & Holloway 1983).

Reservoir stratigraphy

The reservoir was excavated to a depth of approximately 1.50m below the contemporary surface, or 2.50m below the height of the reservoir wall and datum (Figure 5). A thick layer of compact sterile clay 0.75m below surface marks the bottom of the reservoir during the period of Inka use. Immediately above this, a 0.40m matrix of near-uniform semi-compact silt comprises sediment that accumulated in the reservoir after regular maintenance ceased (Inka/ colonial deposits). Local farmers report that several centimetres of sediment accrue annually in comparably sized reservoirs, so this accumulation may represent only a few decades of infilling. A caprid mandible—one of only a few identifiable bone fragments recovered from the sequence—confirms that sediments above the clay reservoir bottom were deposited in the colonial era, likely after the middle of the sixteenth century when non-native fauna became common in the region.

A series of radiocarbon dates from the reservoir sequence offer further temporal precision. Of these dates, two [D-AMS 038322, D-AMS 040194] are from the stratum of concern. Overlap in the calibrated date ranges of these two samples further confirms that the upper silty strata in the reservoir accumulated rapidly. Other dates [D-AMS 038323, D-AMS

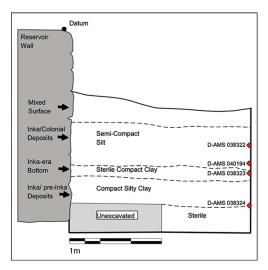


Figure 5. Stratigraphy of excavations in the Pukaraqhay reservoir, indicating locations of dated samples and datum on the reservoir wall (figure by author).

038324], from lower in the sequence, are considerably earlier and are assumed to be from unrelated phases of reservoir construction, which seemingly mixed together Inkaand underlying Formative-era material (2200 BC-AD 200; see Figure 5). Table 1 provides calibrated date ranges for all samples using both the SHcal20 curve and a bespoke curve mixing the SHcal20 curve and the IntCal20 curve to account for seasonal atmospheric mixing between northern and southern hemispheres in the Andes (Marsh et al. 2018; see Ogburn 2012 on mixed curves; see Hogg et al. 2020 and Reimer et al. 2020 for curve data). The use of such mixed curves is increasingly common in the Andes (Lane & Marsh 2023; Arkush et al. 2024). The bespoke

1,5,5-1022).							
Lab code	Stratum See Figure 5	Age (BP)	Material	Calibrated age (95.4%, SHcal20 curve)	Calibrated age (95.4%, mixed curve)	Modelled age assuming post 1532 deposition, mixed curve (95.4%)	Modelled age assuming post 1532 deposition, mixed curve (68.3%)
D-AMS 038322	Inka/Colonial Compact Silt	431 ±32	Bone (collagen)	AD 1422–1617 AD 1422 (90.1%) 1506 AD 1596 (5.3%) 1617	AD 1422–1617 AD 1422 (90.1%) 1506 AD 1596 (5.3%) 1617	AD 1571–1628 (A = 44.9%)	AD 1596–1617
D-AMS 040194	Inka/Colonial Compact Silt	405 ±33	Charcoal	AD 1434–1625 AD 1434 (74.9%) 1523 AD 1575 (20.6%) 1625	AD 1434–1625 AD 1434 (74.9%) 1523 AD 1575 (20.6%) 1625	AD 1557–1633 (A = 78.1%)	AD 1589–1621
D-AMS 038323	Clay reservoir bottom	1115 ±29	Bone (collagen)	AD 895–1025 AD 895 (29.8%) 936 AD 957 (65.7%) 1025	AD 775–995 AD 775 (1.0%) 783 AD 880 (94.4%) 995	N/A	N/A
D-AMS 038324	Silty clay under reservoir bottom	2463 ±28	Bone (collagen)	751–401 BC 751 (18.4%) 684 BC 668 (8.2%) 634 BC 622 (1.0%)612 BC 591 (67.9%) 401 BC	759–419 BC 759 (31.1%) 678 BC 673 (60.0%) 458 BC 441 (3.8%) 419 BC	N/A	N/A

Table 1. Radiocarbon dates from the Pukaraqhay reservoir. The upper two rows are from the stratum deposited in the Colonial era. All dates were calibrated using OxCal v.4.4.4 (Bronk Ramsey 2009). Upper stratum dates were modelled assuming deposition in the Colonial Era (AD 1533–1822).

209

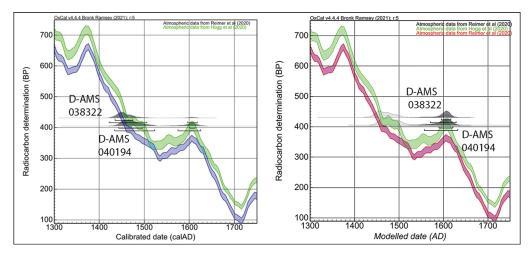


Figure 6. Distribution of calibration probabilities for Inka/Colonial samples from the Pukaraqhay reservoir. Scale bars indicate 95.4% and 68.3% probabilities. Left) unmodelled calibration using SHcal20 curve, note bimodal distribution; right) modelled distribution with mixed curve, note elimination of bimodal distribution (figure by author).

curve and associated OxCal code used here was developed by Lane and Marsh (2023) for Machu Picchu; given the proximity of that site to Ollantaytambo (approximately 30km) I reproduce the Machu Picchu curve exactly.

Fluctuations in the radiocarbon curve in the sixteenth and seventeenth centuries introduce bimodal distribution to calibrated probabilities. As a result, calibrations return a wide range of possible dates at the 95.4% certainty level (Table 1, Figure 6). The introduction of Bayesian priors—here, colonial deposition signalled by the presence of introduced fauna in the sequence—enables elimination of the bimodal issue through the creation of a *terminus post quem* model using the OxCal 'After' function. With assumed deposition after 1532—the earliest possible introduction of non-native caprids—the model returns a high probability that the silty stratum was deposited at the end of the sixteenth or beginning of the seventeenth century AD. The range of possible dates is especially narrow at the 68.3% level of probability. This result suggests that the canal and reservoir were maintained for more than half a century following the collapse of Inka rule, well into the colonial era.

Botanical analysis

Botanical samples from the reservoir provide indicators of changing agricultural practices as the reservoir silted in. Both pollen samples and macroremains were analysed by Luis Huamán Mesía at the Palynology and Palaeobotany Lab at the Universidad Peruana Cayetano Heredia in Lima. Macroremain analysis procedures are reported in Hunter and Huamán Mesía (2023). Pollen samples were processed following Traverse (1988) and were spiked with a known quantity of *Lycopodium* spores to facilitate concentration calculations. Pollen counts were targeted to a minimum of 200 grains per sample, but in several samples the total number

[©] The Author(s), 2024. Published by Cambridge University Press on behalf of Antiquity Publications Ltd

of grains counted was under 200 (Huaman 2019; see Figure 7). This may limit the degree to which pollen counts from those samples represent the plant community surrounding the reservoir.

Pollen results

Pollen grains were either brought to the reservoir via the canal or fell directly onto the reservoir surface ('pollen rain'). The assemblage thus reflects plants directly surrounding the reservoir, plants from the high plains and hillsides traversed by the canal, and, in the case of widely dispersed high pollen producing taxa, the broader region. Pollen concentrations in the sequence are low overall, in line with expected concentrations in dry soils rather than saturated contexts (e.g. Dimbleby 1985). Because of this, I provide both the relative percentages and pollen concentrations in each sample (Figures 8 & 9). Pollen grains are susceptible to repeated desiccation and saturation, so poor preservation may be due to the wet/dry cycle of Andean seasonality. Low pollen counts and variable concentrations from pollen data only where findings are supported by independent datasets, including macroremains, published environmental proxies and the archival record.

The Pukaraqhay pollen sequence suggests both regional and localised ecological transformations during the colonial era. No taxa are ubiquitous throughout the sequence, although Cheno-Ams (species from either the *Chenopodium* or *Amaranthus* genera) appear at all depths except 1.40–1.45m. *Alnus* (alder) was the second most ubiquitous pollen, present in six of the

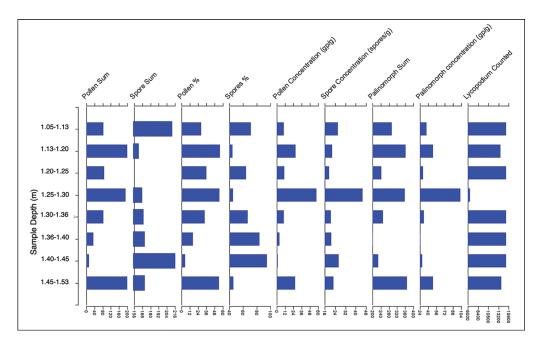


Figure 7. The composition of pollen assemblage counted (Lycopodium spike counts at far right), plotted against depth, in metres, from unit datum. Deposition likely began c. AD 1600 (figure by author).

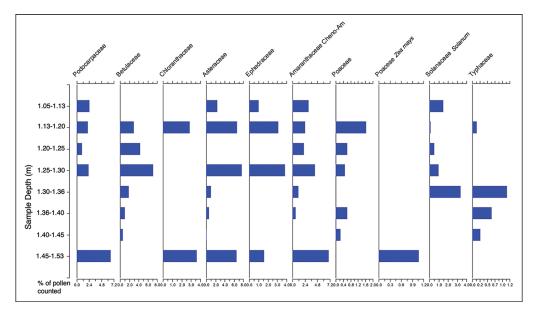


Figure 8. Percentages of major pollen groups in counted assemblage plotted against depth, in metres, from unit datum. Deposition likely began c. AD 1600 (figure by author).

eight samples. This ubiquity likely reflects both the prevalence of alder in the landscape and the high production and wide, wind-blown dispersal of pollen from this taxon. *Podocarpus*, *Solanum* and Poaceae pollen are also present in most samples, although at highly variable concentrations. *Solanum* pollen may represent any of a wide range of Andean taxa. Though it is not possible to definitively identify its source, *Solanum tuberosum* (potato) and other native

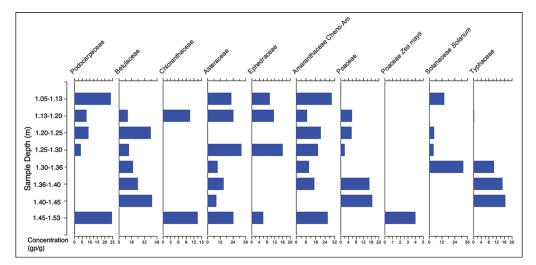


Figure 9. Concentrations of major pollen groups in counted assemblage, with Lycopodium spike plotted against depth, in metres, from unit datum. Deposition likely began c. AD 1600 (figure by author).

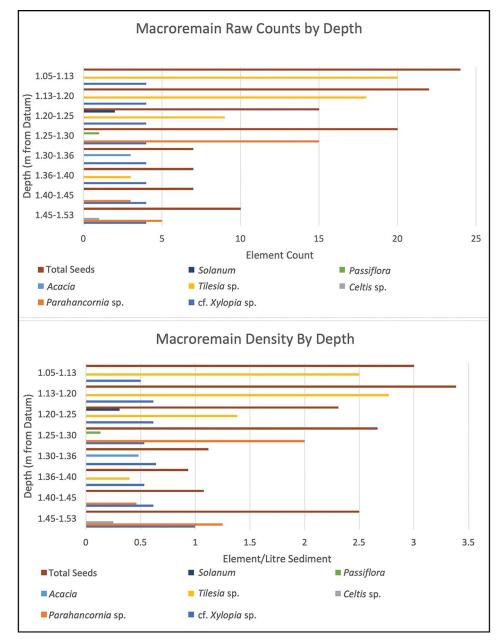


Figure 10. Macroremains raw counts (top) and densities (bottom) by depth. Deposition likely began c. AD 1600 (figure by author).

tubers are commonly dry-farmed in the vicinity of Pukaraqhay today. If the *Solanum* pollen in the sequence is from *S. tuberosum*, the presence of maize pollen in the earliest sample and *Solanum* in subsequent strata may indicate a shift in cultivation practices from maize to tuber growing. As maize cultivation at Ollantaytambo demands significant infrastructural

investment to ensure both irrigation and field drainage, this shift in the pollen assemblage may signal a change in the management of fields surrounding the reservoir or along the path of the canal that precluded maize cultivation. The sequence does not indicate a dramatic drop off in wide-dispersing regional tree cover, suggesting silt was deposited prior to broad regional deforestation in the seventeenth century (Chepstow-Lusty & Winfield 2000). However, the proportion of pollen from herbaceous taxa—in lower depths largely Cheno-Ams and in later samples Poaceae, Solanaceae and Asteraceae—increases over time. Many of these taxa—particularly the Asteraceae—are ruderals that colonise recently disturbed soils or uncultivated fields, and so their presence may indicate erosion or the conversion of land into pasture (e.g. Brugger *et al.* 2019).

Macroremain results

Macroremains recovered from the reservoir are predominantly charred seeds, which were likely deposited following fires in adjacent fields. Macroremains occur at overall densities ranging from 0.615 to 10 elements per litre of sediment. The overall density of these remains trends upwards over time, perhaps indicating more frequent fires in the surrounding area. Plants represented in the assemblage include cf. *Xylopia* sp., *Parahancornia* sp.—both fruitbearing genera common at elevations lower than Ollantaytambo—and *Celtis* sp. (deciduous hackberries). Seeds of *Tilesia*, small plants with distinctive yellow flowers that establish rapidly in disturbed or eroded soils, increase in density through the sequence, perhaps indicating increasingly unstable soils over time. The sequence also contains a single carbonised seed of *Solanum*, further suggesting that that taxon was cultivated around the reservoir as it silted in (Figure 10).

The presence of lower-altitude tree species in the seed assemblage is difficult to interpret. Sixteenth-century cadastral surveys reference a nearby Inka 'guerta' (garden or orchard), perhaps indicating that Inka farmers maintained special conditions around the reservoir to grow exotic fruits (Biblioteca Nacional del Perú (BNP), Manuscritos B-1030, 1629). Such a garden would have required particular care to maintain a microclimate suited to lower-elevation plants. Given that preservation conditions were likely stable across the relatively short period represented by the Pukaraqhay sequence, and that overall macroremain density increases over time, the absence of lower-elevation pollen and macroremains from the upper levels of the reservoir suggest either a significant change in anthropogenic deposition or the disappearance of these taxa from the landscape as the reservoir silted in.

Discussion

Collectively, these data indicate that the infrastructural system to which the Pukaraqhay reservoir belonged broke down around the turn of the seventeenth century, and that this transformation was associated with agroecological shifts in the surrounding landscape, including a possible shift from maize to potato cultivation on nearby fields, the neglect of fields that required special care and repurposing of cultivated land into pasture. In short, infrastructural dereliction and agricultural deintensification. Records from historic cadastral surveys at Ollantaytambo support this interpretation. In 1594, fields surrounding the reservoir were

[©] The Author(s), 2024. Published by Cambridge University Press on behalf of Antiquity Publications Ltd

described as cultivable land, suited for producing maize and potatoes (BNP, Manuscritos B-1030, 1629). In 1659, however, the same fields were listed as "tierras de poco fruto", poorly productive lands upon which little could be cultivated (Archivo Regional de Cusco (ARC), F: Colegio Ciencas, L: 26, f. 115–115v).

Comparison with findings from a stratigraphic core extracted from a wetland called Markaqocha, approximately 10km from Ollantaytambo up the Patacancha Valley, enables regional extrapolation of data from Pukaraghay. The Markagocha core indicates a landscape that was less intensively managed under colonial rule than in the Inka period, characterised by increasing rates of erosion, fire (possibly to clear fields, see Chepstow-Lusty et al. 2009) and deforestation—likely the combined result of colonial demands for timber and the collapse of Inka edicts protecting estate forests (Chepstow-Lusty & Winfield 2000; Chepstow-Lusty et al. 2007). In addition, an increase in the concentration of oribatid mites in the Markaqocha core—a proxy for animal grazing—is aligned temporally with the turn of the seventeenth century, likely reflecting animal introductions at this time (Chepstow-Lusty 2011). In sum, the Markaqocha data suggest a similar suite of ecological transformations at the regional scale as data from the Pukaraqhay reservoir suggest more locally: a shift in land management around the close of the sixteenth century that resulted in large-scale agricultural deintensification. Again, Spanish colonial land evaluations confirm this trend. Between surveys in 1594 and 1629, land use changes in fields across the valley floor and hillside terrace complexes led colonial surveyors to declare approximately half the cultivated land surrounding Ollantaytambo vacant or underused (see Kosiba & Hunter 2017). The delay in the structural transformation of the local agrarian system indicated in the Pukaraghay stratigraphy and chronology suggests that many aspects of the Inka agroecology at Ollantaytambo, including expansive irrigation systems and terrace complexes, continued to be used by local farmers well into the colonial period. Seemingly, farmers who once worked under Inka domination continued to maintain elaborate infrastructures for generations after the collapse of Inka bureaucracies. In turn, this result indicates that farmers sustained the social cohesion required for upkeep of the agrarian system long after the collapse of centralised Inka authority.

This finding of complex agrarian organisation independent of centralised authority reinforces moves by researchers in the Andes to challenge neo-Wittfogelian theories linking complex agricultural infrastructures and a top-down administrative state (e.g. Mayer 2002; Erickson 2006). It also prompts questions: why did land use tend towards deintensification around the end of the sixteenth century? Why were some infrastructures that underpinned intensive cultivation allowed to deteriorate at that juncture? Why did land managers value these fields differently within the context of a transforming colonial political ecology?

In some respects, the timing of transformations in land use at Ollantaytambo is unsurprising. Until roughly the 1570s, Spanish colonisers made few incursions into rural areas and governed through a policy of indirect rule that depended on the authority of local lords. That said, simply linking agroecological transformation to more direct Spanish rule at the close of the 1500s is insufficient to understand why land use changed when it did. Rather, sociopolitical shifts associated with colonialism need to be linked to specific changes in agricultural practice. In the Andes more broadly, researchers have correlated agricultural deintensification during the colonial period with factors such as the climatic cooling of the Little Ice Age, depopulation and the reorganisation and resettlement of agrarian workers by the

[©] The Author(s), 2024. Published by Cambridge University Press on behalf of Antiquity Publications Ltd

Colonial State (see discussion in Wernke 2010; Plekhov *et al.* 2021). These factors are certainly relevant to the Ollantaytambo case study: the community was consolidated into a single tributary town in the 1570s, even as the Little Ice Age reduced altitudinal production limits—perhaps by as much as 80m for some crops—and the population dramatically decreased (Glave & Remy 1983; Kosiba & Hunter 2017). As demography and climate have been discussed elsewhere, I focus here on additional factors that, given the archival record, likely had a disproportional influence in reshaping Ollantaytambo's colonial ecology: namely, newly available plants and animals combined with new modes of land governance.

The introduction of non-native plants and animals fundamentally altered the constraints of production at Ollantaytambo, in the process shifting ecological strictures in place during the era of Inka land management. For instance, the availability of wheat—which can be grown with minimal irrigation and on steeper slopes than maize—expanded the area of land that could be planted with high-value grain crops. Some farmers at Ollantaytambo responded by shifting away from maize cultivation, curtailing the need to maintain irrigation infrastructures, or claiming new lands on previously uncultivated hillsides (Kosiba & Hunter 2017). The value of wheat within the emerging colonial political economy also shifted production incentives. Indeed, the Ollantaytambo *kuraka*, or town leader, collaborated with Spanish colonists to farm wheat commercially between the 1550s and the 1570s (Burns 1999; BNP, Manuscritos A-300). Where wheat cultivation replaced maize, the lower water requirements of the introduced crop may have discouraged the maintenance of irrigation systems.

Introduced animals like pigs, cattle and caprines also shifted agricultural strictures, including by offering modes of production that required less intensive labour inputs. Husbandry of introduced animals became common around Ollantaytambo at the close of the sixteenth century. By the 1590s there were no fewer than 10 estancias in the region, the majority owned and operated by Spanish colonists (Hunter 2021). These ranches kept thousands of animals. In the high reaches of the Sillque Valley, for example, an erstwhile Inka noble named Carlos Inka kept hundreds of cattle and perhaps as many as 3000 sheep. Such herds were not ecologically benign. Andean farmers often complained that animals threatened traditional cultivation practices as they roamed; for instance, in 1608 an Andean noble who grew tubers in high altitude fields above Ollantaytambo complained that Spanish-owned animals were encroaching on his planted fields (ARC, Benficencia Publica, L:46, f:222). Introduced animals also actively contributed to the dereliction of field systems; as they grazed on terraces and drank at canals, they destabilised slopes and toppled retaining walls. Indeed, indicators of increased erosion and pasturing in the Markaqocha core align with the 1594 establishment of an estancia at that site (ARC, Colegio Educandas, L:02). Similarly, the dereliction of the Pukaraqhay reservoir was coincident with the creation of an estancia for keeping goats along the Kachiqhata canal (ARC, Protocolos Notariales N:260, 1618). Grazing on hillside fields would have actively damaged irrigation infrastructures and terraces, and would have disincentivised field maintenance, ultimately rendering some fields unsuited for intensive cultivation. Importantly however, introduced taxa did not influence production on all fields equally; broad and flat fields on the valley floor may have increased in value relative to hillside fields as they were more suited to the newly available technological complex of the ox and plough (Hunter 2021).

[©] The Author(s), 2024. Published by Cambridge University Press on behalf of Antiquity Publications Ltd

The structural transformation of Ollantaytambo's Inka ecology under Spanish rule

The establishment of grazing estancias points to another major structural transformation in the colonial era: the consolidation of privatised ownership over Ollantaytambo's fields. Spanish colonists began claiming land at Ollantaytambo in the 1550s, but these claims accelerated in frequency and expanded in area dramatically in the 1590s (Amado González 1998; Hunter 2021). Ultimately, landholding consolidated in the hacienda system of land management, which concentrated land and social power in the hands of a few individuals by the late 1600s. The proliferation of privatised landholding in the late sixteenth century would have fractured the social organisation required to maintain complex agricultural infrastructures. For instance, land along the canal that feeds the Pukaraqhay reservoir was divided into at least four parcels in the late sixteenth century, including three held by Spaniards and one by a group of Andean people from a distant region (ARC, Protocolos Notariales, N:260, 1618; BNP, Manuscritos B-1030, 1629). Fragmented ownership would have made the co-ordination of maintenance difficult, contributing to the silting of the reservoir, the cessation of canal function and agricultural shifts towards dry farming. Indeed, evidence suggests that the consolidation of landholding at Ollantaytambo by privately held haciendas in the seventeenth century cemented colonial transformations to the region's ecology. Haciendas devoted their most fertile lands to commercial maize production and allocated other lands to worker subsistence or pasturing hacienda herds. As Hunter and Huamán Mesía (2023) point out, the circumstance of servitude likely disincentivised intensive agriculture for worker subsistence. In this sense, the consolidation of colonial property holding marked a comprehensive restructuring of Ollantaytambo's agrarian system, even as Inka-built infrastructures continued to undergird hacienda production.

Conclusion

Data from Ollantaytambo highlight the delayed onset of structural transformations to the Andean regional environment brought about by Spanish colonialism. Substantial agricultural deintensification did not begin in earnest until the close of the sixteenth century: a juncture associated with the reorganisation of peasant communities, mass demographic transformation, the proliferation of introduced agricultural taxa and the expansion of individualised possession of the fields around Ollantaytambo. These findings highlight that the Spanish 'conquest' of the Andes, while initiated in 1532, was drawn out and historically contingent. More tellingly, they suggest that the Andean community at Ollantaytambo independently maintained a significant portion of the elaborate Inka field system around the town through the first half-century of colonial rule. At Ollantaytambo farmers maintained complex infrastructures indelibly linked to a powerful state apparatus for their own ends after collapse of that bureaucracy. Indeed, it is notable that the consolidation of more centralised control under Spanish rule corresponds with agricultural deintensification and the dereliction of agrarian infrastructures. As Wernke (2010) highlights, deintensification is an inherently political process. At Ollantaytambo, eroding terraces and fields were not the inevitable result of colonial rule, rather, they were the result of decisions about land use made, increasingly, by Spanish landowners. Hence, the structural transformation of Ollantaytambo's agrarian system can be understood both as part of a global wave of environmental change initiated by colonialism in the sixteenth century, and as a situated response by agriculturalists to changes

[©] The Author(s), 2024. Published by Cambridge University Press on behalf of Antiquity Publications Ltd

to Ollantaytambo's local political ecology under colonial rule. In this sense, shifts in the ecological system initiated by colonial land management demonstrate the mutual construction of ecology and society at Ollantaytambo; the 'nature' of the agrarian system was, and is, fundamentally a social construct.

Acknowledgements

The author is especially grateful to the Asociación de Productores Agrícolas de Simapuqio and Justo Ccaywa for supporting and collaborating on fieldwork, and to Eliana Vera and Dr Luis Huaman for critical research support. Special thanks to Steve Kosiba for sharing transcriptions of several historical documents, to Jesus Galiano and Alex Usca Baca for archival assistance, and to Mudit Trivedi for assistance with radiocarbon modelling. The author is deeply appreciative of thoughtful comments from two anonymous reviewers.

Funding statement

This research was funded by a National Science Foundation Doctoral Dissertation Research Improvement Grant (#1834850) and a grant from the Rust Family Foundation (RFF-2018-60).

Online supplementary material (OSM)

To view supplementary material for this article, please visit https://doi.org/10.15184/aqy. 2024.200 and select the supplementary materials tab.

Archival resources

The archival resources cited in this article are listed below. These documents are held at the Archivo Regional de Cusco (ARC) and the Biblioteca Nacional del Perú (BNP).

ARC. Colegio Educandas, Legajo. 02, 1568–1722. Venta de tierras en Pire y Marcacocha.

ARC. Beneficencia Publica, Legajo. 46. Tierras y moxones cerca de pachar.

ARC. Colegio Ciencias, Legajo. 26, 1555–1725. Salvador de Mora vecino del pueblo de Ollantaytambo...solicitando amparo de los terrenos que poseía.

ARC. Protocolos Notariales, N:260, 1618-1619. Testigo Luis Vizente.

BNP. Manuscritos A-300, 1581. *Cargos que el ylustre señor capitán Albaro de Mendoça corregidor e juez* (Archivo Libros Raros).

BNP. Manuscritos B-1030, 1629. *Expediente Sobre La Peticion presentada por el Licenciado Luis Enriquez*.

References

- AMADO GONZÁLEZ, D. 1998. Reparto de tierras indígenas y la primera visita y composición general 1591–1594. *Historica* 22: 197–207. https://doi.org/10.18800/historica.199802.001
- ARKUSH, E., W.C. MCCOOL & R.D. SMITH. 2024. The Late Intermediate Period in the south-central Andes (AD 1000–1450): key

problems in chronology. *Quaternary International* 703: 8–20. https://doi.org/10.1016/j.quaint.2023.10.002

BRAY, T.L. 2019. Temporal plurality and temporal transgressions: time and things in an early colonial period mortuary assemblage from northern highland Ecuador. *International Journal*

[©] The Author(s), 2024. Published by Cambridge University Press on behalf of Antiquity Publications Ltd

of Historical Archaeology 23: 816–31. https://doi.org/10.1007/s10761-018-0487-9

- BRONK RAMSEY, C. 2009. Bayesian analysis of radiocarbon dates. *Radiocarbon* 51: 337–60. https://doi.org/10.1017/S0033822200033865
- BRUGGER, S.O., E. GOBET, D. OSMONT, H. BEHLING,
 S.L. FONTANA, H. HOOGHIEMSTRA,
 C. MORALES-MOLINO, M. SIGL, M. SCHWIKOWSKI
 & W. TINNER. 2019. Tropical Andean glacier
 reveals colonial legacy in modern mountain
 ecosystems. *Quaternary Science Reviews*, 220, 1–13.

https://doi.org/10.1016/j.quascirev.2019.06.032

BRYANT, V.M. & R.G. HOLLOWAY. 1983. The role of palynology in archaeology. Advances in Archaeological Method and Theory 6: 191–224. https://doi.org/10.1016/B978-0-12-003106-1. 50010-9

CHEPSTOW-LUSTY, A. 2011. Agro-pastoralism and social change in the Cuzco heartland of Peru: a brief history using environmental proxies. *Antiquity* 85: 570–82. https://doi.org/10.1017/S0003598X0006796X

CHEPSTOW-LUSTY, A. & M. WINFIELD. 2000. Inca agroforestry: lessons from the past. *AMBIO: A Journal of the Human Environment* 29: 322–28. https://doi.org/10.1579/0044-7447-29.6.322

CHEPSTOW-LUSTY, A., M. FROGLEY, B. BAUER, M. LENG, A. CUNDY, K. BOESSENKOOL & G. ALAIN. 2007. Evaluating socio-economic change in the Andes using oribatid mite abundances as indicators of domestic animal densities. *Journal of Archaeological Science* 34: 1178–86.

https://doi.org/10.1016/j.jas.2006.12.023

CHEPSTOW-LUSTY, A. *et al.* 2009. Putting the rise of the Inca Empire within a climatic and land management context. *Climate of the Past* 5: 375–88. https://doi.org/10.5194/cp-5-375-2009

COVEY, R.A. 2020. Inca apocalypse: the Spanish Conquest and the transformation of the Andean world. New York: Oxford University Press.

D'ALTROY, T.N. 2018. Inca political organization, economic institutions, and infrastructure, in S. Alconini & A. Covey (ed.) *The Oxford handbook of the Incas*: 205–26. Oxford: Oxford University Press. https://doi.org/10.1093/oxfordhb/ 9780190219352.013.15

DEDRICK, M., P.A. MCANANY & A.I. BATÚN ALPUCHE. 2023. Tracing the structural consequences of colonialism in rural Yucatán, Mexico. *American Anthropologist* 125: 390–403. https://doi.org/10.1111/aman.13843

DIMBLEBY, G.W. 1985. *The palynology of archaeological sites*. London: Academic Press.

ERICKSON, C. 2006. The domesticated landscapes of the Bolivian Amazon, in W.L. Balée & C.L. Erickson (ed.) *Time and complexity in historical ecology: studies in the neotropical lowlands*: 235–78. New York: Columbia University Press.

GLAVE, L.M. & M.I. REMY. 1983. Estructura agraria y vida rural en una region Andina: Ollantaytambo entre los siglos XVI–XIX. Cusco: Centro de estudios rurales andions, 'Bartolome de las casas'.

GRANT, J. & K. LANE. 2018. The political ecology of late South American pastoralism: an Andean perspective A.D. 1,000–1,615. *Journal of Political Ecology* 25: 446–69. https://doi.org/10.2458/v25i1.23071

HOGG, A.G. *et al.* 2020. SHCal20 Southern Hemisphere calibration, 0–55,000 years cal BP. *Radiocarbon* 62: 759–78. https://doi.org/10.1017/RDC.2020.59

Hu, Di. 2022. The fabric of resistance: textile workshops and the rise of rebellious landscapes in colonial Peru. Tuscaloosa: The University of Alabama Press.

HUAMAN, L. 2019. Simapuqio: análisis de granos de polen y esporas. Laboratorio De Palinología Y Paleobotánica: Universidad Peruana Cayetano Heredia.

HUNTER, R.A. 2021. Colonial agrarianism: a historical archaeology of land and labor in Cusco, Peru. Unpublished PhD dissertation, University of Chicago.

HUNTER, R.A. & L. HUAMÁN MESÍA. 2023. Plant use and peasant politics under Inka and Spanish rule at Ollantaytambo, Peru. *Journal of Anthropological Archaeology* 71.

https://doi.org/10.1016/j.jaa.2023.101529

KOSIBA, S. 2015. Of blood and soil: tombs, wak'as, and the naturalization of social difference in the Inka heartland, in T.L. Bray (ed.) *The archaeology* of wak'as: explorations of the sacred in the pre-Columbian Andes: 167–212. Boulder: University Press of Colorado.

 2018. Cultivating empire: Inca intensive agricultural strategies, in S. Alconini & A. Covey (ed.) *The Oxford handbook of the Incas*: 227–46. Oxford: Oxford University Press.

https://doi.org/10.1093/oxfordhb/ 9780190219352.013.22.

- KOSIBA, S. & A.M. BAUER. 2013. Mapping the political landscape: toward a GIS analysis of environmental and social difference. *Journal of Archaeological Method and Theory* 20: 61–101. https://doi.org/10.1007/s10816-011-9126-z
- KOSIBA, S. & R.A. HUNTER. 2017. Fields of conflict: a political ecology approach to land and social transformation in the colonial Andes (Cuzco, Peru). *Journal of Archaeological Science* 84: 40–53. https://doi.org/10.1016/j.jas.2017.06.001
- LAMANA, G. 2008. Domination without dominance: Inca–Spanish encounters in early colonial Peru. Durham (NC): Duke University Press.
- LANE, K. & E.J. MARSH. 2023. Absolute chronology revisited: integrating precise Bayesian models from Machu Picchu with Inca ethnohistoric praise narratives. *Quaternary International*. https://doi.org/10.1016/j.quaint.2023.11.006
- LANGLIE, B.S. 2018. Building ecological resistance: Late Intermediate Period farming in the south-central highland Andes (CE 1100–1450). *Journal of Anthropological Archaeology* 52: 167–79.

https://doi.org/10.1016/j.jaa.2018.06.005

MARSH, E.J., M.C. BRUNO, S.C. FRITZ, P. BAKER, J.M. CAPRILES & C.A. HASTORF. 2018. IntCal, SHCal, or a mixed curve? Choosing a ¹⁴C calibration curve for archaeological and paleoenvironmental records from tropical South America. *Radiocarbon* 60: 925–40. https://doi.org/10.1017/RDC.2018.16

- MAYER, E. 2002. *The articulated peasant: household economies in the Andes.* Boulder (CO): Westview Press.
- MORRISON, K.D. 2018. Empires as ecosystem engineers: toward a nonbinary political ecology. *Journal of Anthropological Archaeology* 52: 196–203. https://doi.org/10.1016/j.jaa.2018.09.002
- NILES, S.A. 1999. *The shape of Inca history: narrative and architecture in an Andean empire*. Iowa City: University of Iowa Press.
- NORMAN, S. 2019. An archaeology of Taki Onqoy: revitalization and entanglement in colonial Peru. Unpublished PhD dissertation, Vanderbilt University.
- OGBURN, D.E. 2012. Reconceiving the chronology of Inca imperial expansion. *Radiocarbon* 54:

219–37.

https://doi.org/10.2458/azu_js_rc.v54i2.16014

PLEKHOV, D. *et al.* 2021. Linking past and present land-use histories in southern Amazonas, Peru. *Remote Sensing* 13.

https://doi.org/10.3390/rs13122274

- PROTZEN, J.-P. 1992. Inca architecture and construction at Ollantaytambo. New York: Oxford University Press.
- QUAVE, K. 2018. Royal estates and imperial centers in the Cuzco region, in S. Alconini & A. Covey (ed.) *The Oxford handbook of the Incas*: 101–18. Oxford: Oxford University Press. https://doi.org/10.1093/oxfordhb/ 9780190219352.013.41
- REIMER, P.J. *et al.* 2020. The IntCal20 Northern Hemisphere radiocarbon age calibration curve (0–55 cal kBP). *Radiocarbon* 62: 725–57. https://doi.org/10.1017/RDC.2020.41
- Rosenzweig, M.S. & J.M. Marston. 2018. Archaeologies of empire and environment. *Journal of Anthropological Archaeology* 52: 87–102.

https://doi.org/10.1016/j.jaa.2018.08.004

- TRAVERSE, A. 1988. *Paleopalynology*. London: Unwin Hyman.
- VANVALKENBURGH, P. 2019. The past, present, and future of transconquest archaeologies in the Andes. *International Journal of Historical Archaeology* 23: 1063–80. https://doi.org/10.1007/s10761-018-0484-z
- WERNKE, S. 2010. A reduced landscape: toward a multi-causal understanding of historic period agricultural deintensification in highland Peru. *Journal of Latin American Geography* 9: 51–83. https://doi.org/10.1353/lag.2010.0031
- 2013. Negotiated settlements: Andean communities and landscapes under Inka and Spanish colonialism. Gainesville: University Press of Florida.
- WOLFE, P. 2006. Settler colonialism and the elimination of the native. *Journal of Genocide Research* 8: 387–409.

https://doi.org/10.1080/14623520601056240

ZIMMERER, K.S. 1991. Wetland production and smallholder persistence: agricultural change in a highland Peruvian region. Annals of the Association of American Geographers 81: 443–63. https://doi.org/10.1111/j.1467-8306.1991. tb01704.x

[©] The Author(s), 2024. Published by Cambridge University Press on behalf of Antiquity Publications Ltd