# The JOURNAL of THE INSTITUTE OF NAVIGATION

Vol.	23,	NO.	2		APRIL		1970
N				o Lunar Land R. K. Osbu			131
T	he Use V.J.		Weather	r Radar as a '	Terrain Warni	ng System	149
T		Ature 7 Vehry		recasting for	S.S.T. Cruise	Levels	164
Ir		ed Na		n by Least Sq	luare Adjustme	ent	174
A		Histor		autical Logs	to A.D. 1800		187
0	n the H. T		ing Dist	tances of Gia	nt Vessels		196
N		ing a N BEAT	New Ra	dar			212
Ir				DD.L.WR			221
R		line S. Turi		with a Compu	ıter		233
T	he Ton L. O		anyon (	Commission o	of Inquiry		238
				1	FORUM		
		on and C. BEL	the Perspe	ectivity			251
		ce Off b W. Cr		l Sextant Angle			253
	Captai		Gama's I	Direct Method fo	or Star-sight Reduc	tion	255
	-		to the Rul CKCROF				258
R	ecord						265
R	eview	3					266

#### THE INSTITUTE OF NAVIGATION AT THE ROYAL GEOGRAPHICAL SOCIETY 1 KENSINGTON GORE LONDON SW 7

JOHN MURRAY (PUBLISHERS) LTD., 50 ALBEMARLE STREET, LONDON WI

PRICE THIRTY SHILLINGS (£1.50)

https://doi.org/10.1017/S0373463300038339 Published online by Cambridge University Press

#### THE INSTITUTE OF NAVIGATION

Patron

H.R.H. THE PRINCE PHILIP DUKE OF EDINBURGH, K.G., K.T., O.M.

OFFICERS AND COUNCIL 1969- 70

President A. Stratton

Vice-Presidents G. E. Beck Rear Admiral G. S. Ritchie, c.b., d.s.c.

> Honorary Treasurer F. A. Haworth

Chairman of the Technical Committee Dr. G. E. R. Deacon, C.B.E., F.R.S.

Chairman of the Membership and Fellowship Committee Captain V. A. M. Hunt, C.B.E.

Other Members of Council							
J. H. Beattie	Captain R. Hart, C.B.E., D.S.O., D.S.C.						
W. O. Broughton	G. A. B. King						
W. J. Chamley	Captain F. L. Main						
Captain C. H. Cotter	H. E. Smith						
Group Capt. D. F. H. Grocott, C.B.E., A.F.C.	R. Whalley						

Executive Secretary: M. W. Richey, M.B.E.

#### The Journal of the Institute of Navigation

THE Journal is published quarterly by the Institute and is edited by M. W. RICHEY. It contains original papers contributing to the science of navigation, including those presented at meetings of the Institute together with the ensuing discussion. In addition the Journal includes a record of current navigational work, reviews of important books, and other matters of concern to those interested in navigation. The views expressed in the Journal are not necessarily those of the Institute, or of any organization or department to which the authors may belong. In the case of some papers Crown Copyright may be reserved.

The *Journal* is issued free to all members of the Institute. It is sold to the public at thirty shillings per copy or, by subscription, at one hundred and twenty-five shillings per annum (post free) and may be obtained through all booksellers and John Murray (Publishers) Ltd., 50 Albemarle Street, London W1.

Contributions, which are welcomed from both members and non-members, should be addressed to the Editor.

Enquiries for advertising space should be addressed to the Institute offices.

The postal address of the Institute is:

The Institute of Navigation, at The Royal Geographical Society, 1 Kensington Gore, London SW7

Telephone: 01-589 5021

# Decca world leaders in marine electronics

Decca Transar Radar Decca ISIS 300 Integrated Ship Instrumentation System Decca Navigator System Decca Arkas Automatic Pilot

Decca Radar Limited The Decca Navigator Company Limited Decca House, Albert Embankment London SE1



https://doi.org/10.1017/S0373463300038339 Published online by Cambridge U



# Kelvin Hughes for the wide ocean spaces (and very narrow waterways)


A complete range of equipment for navigation, fish detection and special applications

### KELVIN HUGHES

New North Road, Hainault, Ilford, Essex. Tel:01-500 1020 London Showroom: St. Clare House, Minories, E.C.3.







# 'Electronic Chernikeeff'

The ideal Log for all Mercantile purposes—backed by almost 50 years actual experience in the design and manufacture of Impeller Logs.

Log makers to the British Admiralty and Overseas Navies for more than 40 years.

- I Accurate and dependable at all speeds down to 'bare steerage way'.
- 2 Suitable for Ship's Side or Bottom Mounting-no loss of accuracy.
- 3 The Retractable Log Tube can be supplied with remotely controlled 'raising and lowering' system.
- 4 Has outputs for True-Motion Radar, Data Logging, Decca ISIS-300.
- 5 Lower installation costs—simple maintenance.

MARCONI-MARINE world wide service is available to users.

Sole Makers

The Submerged Log Company (1962) Limited, 565/569 High Road, Chiswick, London, W.4, England Telephone: CHISWICK 01-9946685/6 Telegrams: CHERLOG LONDON W.4

## **Authoritative Sailing-Ship Books**

#### **COOLIE SHIPS AND OIL SAILERS**

This book is a record of two special phases of sea life in Sailing Ships 190 Pages  $9\frac{1}{2}^{"} \times 7\frac{1}{2}^{"}$  56 Illustrations 42/-(per post 46/6)

#### THE COLONIAL CLIPPERS

The Great Wooden Ships of the Blackwall and other lines400 Pages  $9\frac{1}{2}^{"} \times 7\frac{1}{2}^{"}$ 81 Illustrations, 4 Plans54/- (per post 58/6)

#### THE CHINA CLIPPERS

A History of the celebrated Clipper Ships in the Chinese Opium and Tea Trades 310 Pages  $9\frac{1}{2}^{"} \times 7\frac{1}{2}^{"}$  34 Illustrations 50/- (per post 54/6)

#### THE LOG OF THE "CUTTY SARK"

The most authentic work, compiled from her log books and captain's abstracts 344 Pages  $9\frac{3}{7} \times 7\frac{1}{7}$  52 Illustrations, 9 Plans 70/- (per post 74/6)

#### THE LAST OF THE WINDJAMMERS

Vol. I. The Sailing Ships of the Seventies-Eighties								
535 Pages $9\frac{1}{4}$ " $\times$ 7 $\frac{1}{4}$ " 126 Illustrations, 17 Plans	72/ (per post 76/6)							
Vol. II. The Deep-Water Sailing Ships, 1888–1928								
470 Pages 9 <sup>+</sup> × 7 <sup>+</sup> 174 Illustrations, 17 Plans	60/- (per post 64/6)							

#### By BASIL LUBBOCK

All Lubbock's work is the product of original and comprehensive research. These books are recommended without reserve to the student of the sailing-ship

#### **MASTING AND RIGGING**

The Clipper Ship and Ocean Carrier

66/- (per post 70/6)

#### SAILING SHIP RIGS AND RIGGING

With authentic plans of famous vessels.

40/- (per post 41/9)

#### **PLANK-ON-FRAME MODELS** and Scale Masting and Rigging

Vol. I. 40/- (per post 41/9) Vol. II. 40/- (per post 41/9)

By HAROLD A. UNDERHILL A leading authority on Sail and Ship Modelling

Catalogue "N" giving further titles and details, free on request

### BROWN, SON & FERGUSON, LTD.,

52 DARNLEY STREET, GLASGOW, S.1. https://doi.org/10.1017/S0373463300038339 Published online by Cambridge University Press

### THE INTERNATIONAL HYDROGRAPHIC BUREAU

Avenue Président J. F. Kennedy, MONACO

publishes

twice a year, in January and July, an English and a French edition of

# THE INTERNATIONAL HYDROGRAPHIC REVIEW

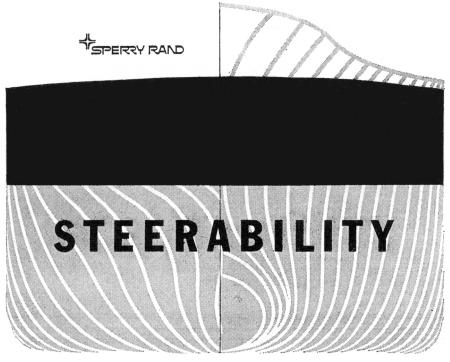
This publication contains articles of topical interest on hydrography, hydrographic surveying and related subjects.

Each number contains an average of 160 pages,  $18 \times 27$  cm., and numerous illustrations.

Price per number 50/- or \$6 (U.S.), post free in Europe.

Orders should be sent direct to the Bureau's Headquarters in Monaco, but payments can be made to the Bureau's account at Barclays Bank Ltd., Chief Foreign Branch, 152-156 Upper Thames Street, London, E.C.3. Specify English or French edition when ordering.

A reduction of 25% on the price quoted is allowed to booksellers. A reduction of 30% is granted to naval or merchant marine officers of the Bureau's Member States, provided the order is sent direct to the Bureau.



## ASK SPERRY ABOUT RATE PILOTS...




Modern high-efficiency hull forms frequently do everything except steer well, particularly at low speeds. Our new range of Rate Pilots detects an incipient swing long before the human eye or standard equipment can perceive it, immediately applying a *little* emount of rudder in ample time to prevant dangerous and wasteful swings developing. First in the new range of Sperry Rate Pilots is the Twin Rate Duplex.

#### COMPUTER ANALYSIS OF HULL & STEERING CHARACTERISTICS

Sperry's new range of Rate Gyro Pilots is backed by a unique theoretical study/computer capability, enabling hull performance to be simulated well in advance, at the same time highlighting unusual steering characteristics: this enables corrective measures to be taken at the design stage, to ensure directional stability and perfect steering control, with minum use of rudder.




GYROSCOPE DIVISION BRACKNELL BERKSHIRE ENGLAND



We are proud to be associated with the wide variety of famous, and not so famous, ships that have relied on the Decca Navigator since it was first introduced commercially over 20 years ago.





The Torrey Canyon stranded on the Seven Stones. An analysis of the facts of the disaster containing a strong criticism of the Commission of Inquiry appears on page 238. (Photo, The Times.)