Environmental Conservation



cambridge.org/enc

Research Paper

Cite this article: Prasniewski VM et al. (2024) Economic risks of environmental setbacks in Brazil's Iguaçu National Park. *Environmental Conservation* page 1 of 9. doi: 10.1017/ S0376892924000201

Received: 12 July 2024 Revised: 12 August 2024 Accepted: 12 August 2024

Keywords:

Atlantic Forest; Caminho-do-Colono; ecosystem services; environmental services; PADDD; protected areas

Corresponding author: Victor Mateus Prasniewski; Email: victor.mateus.pras@gmail.com

© The Author(s), 2024. Published by Cambridge University Press on behalf of Foundation for Environmental Conservation.



Economic risks of environmental setbacks in Brazil's Iguaçu National Park

Victor Mateus Prasniewski^{1,2}, Neucir Szinwelski³, Carlos Rodrigo Brocardo², Philip Martin Fearnside⁴ and Thadeu Sobral-Souza⁵

¹Programa de Pós-graduação em Ecologia e Conservação da Biodiversidade, Universidade Federal do Mato Grosso, Cuiabá, Mato Grosso, Brazil; ²Universidade Federal da Fronteira Sul, Realeza, Paraná, Brazil; ³Universidade Estadual do Oeste do Paraná, Jardim Universitário, Cascavel, Paraná, Brazil; ⁴Instituto Nacional de Pesquisas da Amazônia (INPA), Manaus, Amazonas, Brazil and ⁵Departamento de Botânica e Ecologia, Universidade Federal do Mato Grosso, Cuiabá, Mato Grosso, Brazil

Summary

Iguaçu National Park, a UNESCO World Heritage Site, faces threats from proposed legislation aimed at downgrading its protection to allow reopening of the Caminho-do-Colono road, which would fragment the National Park. This study assesses the National Park's importance in preserving native vegetation and its economic significance via payments for environmental services. We evaluated different scenarios, demonstrating how these resources are vital for certain municipalities. By comparing economic performance before and after the road's closure, our findings reveal that, contrary to local beliefs, the closure did not negatively impact the local economy. Additionally, these legislative bills are legally infeasible and fail to offer environmental or economic benefits, favouring small interest groups over the collective good. This research highlights that the Caminho-do-Colono road is not a viable approach to municipal development. Instead, maintaining the National Park's integrity is crucial for both ecological preservation and economic stability in the region. Our analysis underscores the broader implications of environmental conservation efforts and the necessity of rejecting projects that compromise protected areas. This study provides a comprehensive evaluation of the National Park's role, emphasizing the need for sustainable development that aligns with environmental and community well-being.

Introduction

The Atlantic Forest has been almost destroyed by 500 years of human exploitation (Dean 1995, Joly et al. 2014), and what remains of its original formation is heavily fragmented into thousands of small and isolated forest patches (Ribeiro et al. 2009). Due to these impacts, a significant portion of its biodiversity has been irrevocably lost, but the biodiversity that persists makes the Atlantic Forest one of the world's five most important biodiversity hotspots (Myers et al. 2000, Joly et al. 2014). The drastic reduction in forest cover of the Atlantic Forest is largely due to logging and the establishment of agricultural areas (Galindo-Leal & Câmara 2005). Most of what is left of the Atlantic Forest in Brazil is concentrated in areas with steep slopes, where agriculture is difficult, such as the Serra do Mar, Paranapiacaba and the Mantiqueira areas (Tabarelli et al. 2010). The only exception in Brazil, where a large Atlantic Forest remnant occurs in less rugged terrain, is ParNa Iguaçu (Iguaçu National Park), created in 1939 around the iconic Iguaçu Falls, a UNESCO World Heritage Site (UNESCO 2022) and one of the seven natural wonders of the world due to its scenic beauty (N7W 2022). ParNa Iguaçu along with protected and unprotected areas in the province of Missiones (Argentina) form one of the largest remnant patches of Atlantic Forest, at almost 1 million ha (Ribeiro et al. 2009).

The scenic beauty of the Iguaçu Falls is an example of an ecosystem service that natural ecosystems provide to humans free of charge (Tallis & Kareiva 2005). However, ParNa Iguaçu represents much more than just its falls, with various other important ecosystem services provided by its 185 000 ha. ParNa Iguaçu boasts a vast biodiversity: 619 known species of vascular plants (Trochez et al. 2017), 335 bird species (Straube et al. 2004), 102 mammals (Brocardo et al. 2019), 12 amphibians (ICMBio 2018), 48 reptiles (ICMBio 2018) and invertebrates including 89 species of butterflies (Fianco et al. 2022), 135 species of Cerambycidae beetles (Barros et al. 2020) and over 800 known species of other invertebrates (ICMBio 2018). All of these numbers are undoubtedly underestimates.

In Brazil, the conservation and preservation of natural habitats and, consequently, the maintenance of ecosystem services are incentivized through payment for environmental services by transferring financial resources from the state governments to the municipalities (counties). The Imposto sobre Circulação de Mercadorias e Serviços (ICMS; or Tax on Circulation of Goods and Services) is a state tax, the implementation of which is governed by Article 155 of the Federal

Constitution (Brazil 1988). In the state of Paraná, 25% of the amount collected from this tax is transferred to municipalities according to a Municipality Participation Index, and state legislation stipulates that 5% of this transfer be allocated to municipalities that have water supply catchment areas for neighbouring municipalities, conservation units or Indigenous lands. This gave rise to the ICMS-e (ecological ICMS), which was pioneered by Paraná (Paraná 1991) and serves as a model now adopted by almost all Brazilian states. In 2021, Paraná transferred almost 478 million reais (~93 million USD - conversion as of 20 May 2024) to Paraná municipalities in ICMS-e, of which the 13 municipalities bordering ParNa Iguaçu received 29 million reais due to the National Park (IAT 2022). This amount can increase with the improvement or expansion of municipal conservation areas or can decrease due to factors such as the reduction, extinction or recategorization of conservation units (Bernard et al. 2014). Thus, investment in the persistence of protected areas and water catchment areas is a way to ensure the maintenance of various ecosystem services, biodiversity, environmental health, human well-being and the economic health of municipalities.

However, despite being iconic and environmentally and economically important, ParNa Iguaçu has been facing serious threats and pressures, including the processing of two bills directly affecting the National Park that are advancing through committees in the National Congress: PL 7123/2010 (Maria 2019) and PL 984/ 2019 (Couto 2010), setting a precedent that may affect other conservation units (protected areas for biodiversity). Both bills propose changes to Law 9985/2000, which establishes the National System of Nature Conservation Units, or SNUC (Brazil 2000), to establish a new type of protected area: the 'park-road'. This new type of protected area would be a 'sustainable use' conservation unit under the terms of Article 14 of Law 9985/2000, reducing the current level of conservation and protection of ParNa Iguaçu. These bills propose the reopening of the Caminho-do-Colono road along a route through secondary forest with over 20 years of regeneration, where, prior to 2001, a road cut through the National Park for 17.5 km between the municipalities of Serranópolis do Iguaçu and Capanema (Prasniewski et al. 2020).

Such proposals imply environmental damage from National Park fragmentation, wildlife roadkill and deforestation for road construction, as well as potentially increasing illegal activities within the National Park (Prasniewski et al. 2022). They would also cause significant economic losses to the region (Ortiz 2009). A reduction in either the area of a conservation unit or its protection status would result in decreased transfers of ICMS-e to the affected municipalities, harming the region's development instead of improving it, the latter being what the local population generally believes would occur. Especially in the municipalities of Serranópolis do Iguaçu and Capanema, residents have often been influenced by political leaders who argue in favour of opening the Caminho-do-Colono road using discourse that has been characterized as fallacious and simplistic (Garcia & Baptiston 2014, Kropf & Eleutério 2015). In contrast, the national view is against the road's opening; in a poll conducted by the Chamber of Deputies, 95% of those interviewed were against opening the road (Câmara dos Deputados 2023). Nevertheless, Bill 7123/2010 was approved by the Chamber of Deputies (G1 2013) and is under review in the Federal Senate, and Bill 984/2019 had its urgency regime approved by 315 votes in favour versus 180 against (G1 2021) and is awaiting consideration by the plenary of the Chamber.

The present study investigates the economic and environmental implications of reopening the Caminho-do-Colono road through ParNa Iguaçu. We assessed the importance of ParNa Iguaçu for biodiversity conservation and for the economy of the municipalities in the region through payment for environmental services as well as the potential economic impacts of reopening the Caminhodo-Colono road. The main objective is to assess the impact of proposed legislative changes on the conservation of the National Park and its economic importance to local municipalities through ICMS-e. Despite the recognized importance of protected areas, there is limited empirical evidence on the economic impacts of opening or closing roads in these areas, particularly in the context of the Atlantic Forest. We evaluated the National Park's contribution to maintaining native vegetation cover in the region, testing the hypothesis that, outside its boundaries, the amount of native forest decreased significantly between 1985 and 2020 due to deforestation, while inside the National Park the amount of forest remained stable. We estimated the economic importance of ParNa Iguaçu for the municipalities either overlapping or neighbouring the National Park, testing the hypothesis that ICMS-e significantly contributes to the economic performance of these municipalities and that the reopening of the Caminho-do-Colono road would have negative impacts on this performance. Finally, we calculated whether the economic performance of the municipalities was affected by the closure of the Caminho-do-Colono road, testing the hypothesis that the road closure did not affect the economic performance of the municipalities or the region. Understanding the consequences of such legislative actions is crucial for informing policy decisions that balance conservation and development goals in biodiversity hotspots such as the Atlantic Forest.

Materials and methods

Study area

ParNa Iguaçu was created by Decree 1035/1939 and expanded by Decrees 6506/1944 and 6587/1944, with its current territorial boundaries and area (185 262.00 ha) defined by Decree 86,676/ 1981, which excluded 1400 ha in the northern portion and included the Iguaçu River as part of the National Park (Brazil 1939, 1944a,b, 1981). ParNa Iguaçu is almost completely surrounded by an agricultural matrix of soybeans, corn and wheat (Fig. 1), and it has two important routes for transportation of people and goods: the BR-277 and BR-163 highways. These highways would continue to be the transportation routes for agricultural commodities from the municipalities bordering the National Park, even if the Caminho-do-Colono road were to be reconstructed, as the proposed road would not shorten the route to export ports. Outside of the National Park, the few forest fragments in the region are scattered and small. ParNa Iguaçu has a subtropical climate (Cfa in the Köppen classification), with an average annual temperature of 21°C and 1807 mm of rainfall at the lowest altitude of the National Park (minimum 140 m in Foz do Iguaçu) and an average temperature of 19.9°C and 1933 mm of precipitation at the highest altitude (750 m in Céu Azul; Alvares et al. 2013). The topography is flatter in the western part of the National Park, with gently sloping hills, while the eastern and northern parts have more rugged terrain (Salamuni et al. 2022). The National Park is located in the lower Iguaçu basin, and its drainage network is composed of tributaries on the right bank of this river. The Iguaçu River has six hydroelectric dams, the most recent of which is only 500 m from the eastern border of the National Park, significantly impacting the water regime. Six municipalities have territory within the National Park boundaries

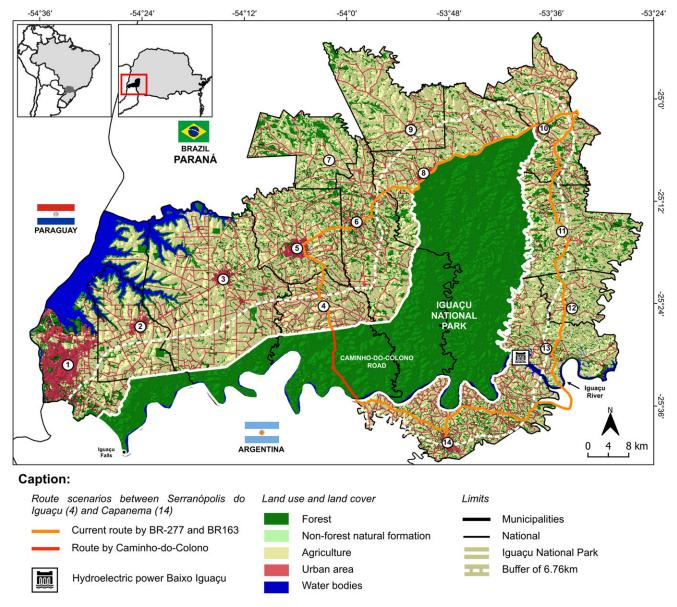


Figure 1. Map of the study region covering ParNa Iguaçu and its neighbouring municipalities: (1) Foz do Iguaçu; (2) Santa Terezinha do Itaipu; (3) São Miguel do Iguaçu; (4) Serranópolis do Iguaçu; (5) Medianeira; (6) Matelândia; (7) Ramilândia; (8) Céu Azul; (9) Vera Cruz do Oeste; (10) Santa Tereza do Oeste; (11) Lindoeste; (12) Santa Lúcia; (13) Capitão Leônidas Marques; (14) Capanema.

(Foz do Iguaçu, São Miguel do Iguaçu, Serranópolis do Iguaçu, Matelândia, Céu Azul and Capanema), in addition to eight municipalities neighbouring the National Park (Santa Terezinha de Itaipu, Medianeira, Ramilândia, Santa Tereza do Oeste, Vera Cruz do Oeste, Lindoeste, Santa Lúcia and Capitão Leônidas Marques; Fig. 1). The municipality of Ramilândia was not included in the analyses of ICMS-e and economic performance because it does not receive any ICMS-e resources from ParNa Iguaçu.

Importance of ParNa Iguaçu for maintaining native vegetation cover

To assess the importance of ParNa Iguaçu to maintaining native vegetation cover, we first defined the area for analysis using the polygon of the National Park's territorial boundaries available on the website of the Chico Mendes Institute for Biodiversity Conservation (ICMBio; ICMBio 2022). To assess the regional context of land use and land cover outside the National Park boundaries, we defined a buffer of 6.76 km (Fig. 1). This buffer was drawn so that both polygons, one representing the National Park and the other representing the surrounding region, had the same area (169 856.47 ha). To test the hypothesis that the amount of native forest decreased in the region surrounding the National Park while it remained stable within it, we used deforestation data provided by the 'Deforestation and Regeneration' database on the MAPBIOMAS 6.0 platform (MAPBIOMAS 2022) for the period from 1988 to 2019, and clipped it to the study area. From the rasters downloaded for each year, we extracted information on the area occupied by native vegetation within the National Park boundaries and for the surrounding region. With these data, we constructed a linear regression model, with a Gaussian distribution, having the area occupied by native vegetation as the response variable (y-axis),

year (1988–2019) and location (inside and outside the National Park), as well as the interactions between these terms, as predictor variables (x-axis).

Importance of ParNa Iguaçu for the economy of the municipalities

To test the hypothesis that ICMS-e significantly contributes to the economic performance of municipalities within and adjacent to ParNa Iguaçu, we used economic data from the Instituto Paranaense de Desenvolvimento Econômico e Social (IPARDES; IPARDES 2023). We employed annual ICMS-e data, disbursed to municipalities (Capanema, Céu Azul, Foz do Iguaçu, Matelândia, São Miguel do Iguaçu, Serranópolis do Iguaçu, Santa Lúcia, Capitão Leônidas Marques, Lindoeste, Vera Cruz do Oeste and Medianeira), along with municipal revenue and expenditure data for each of these municipalities. The ICMS-e data used in this stage are specifically related to values derived from the presence of ParNa Iguaçu, considering the National Park's own area plus any surrounding areas, such as Riparian Forests, Permanent Preservation Areas and Legal Reserves (if applicable), as per Annex III of the Instituto Ambiental do Paraná (IAP) Directive (IAT 1998). This exclusion removes ICMS-e values originating from other conservation units. The metric used to represent the economic performance of the municipalities was the 'Liquidity Index' (LI), estimated as the ratio of revenues to expenses of the municipalities, where values greater than 1 indicate a surplus and values less than 1 indicate a deficit in public accounts. To obtain the LI values with and without ICMS-e, we subtracted the ICMS-e value from the revenue of each municipality for each year from 1998 to 2021 (Table S1). The period from 2012 to 2014 was not considered due to a lack of available data on the disbursement from each conservation unit to each municipality. With these observations, we conducted a Wilcoxon test for each municipality, adjusting LI as the response variable (y-axis) and revenues with ICMS-e and without ICMS-e as predictor variables (x-axis).

Impacts of reopening the Caminho-do-Colono road on municipal economies

To test the hypothesis that the reopening of the Caminho-do-Colono road might impact the transfer of ICMS-e to municipalities due to the reduction in conservation quality scores of ParNa Iguaçu in the ICMS-e calculation table, we estimated the potential impacts of reopening this road on these scores. At this stage, we only used ICMS-e values from ParNa Iguaçu, disregarding values from surrounding areas, because only the area of ParNa Iguaçu would be affected by the reopening of the Caminho-do-Colono road. The biodiversity ICMS-e for a conservation unit (CU) in a given municipality is calculated considering the following parameters: (1) the municipality's area; (2) the area of the conservation unit within the municipality; (3) a basic conservation factor (FCb), defined for federally owned units as 0.70 if the unit was created after the municipality's emancipation and as 0.35 if before; (4) the variation of the current year's CU quality score compared to the previous year (ΔQuc), which cannot exceed 0.55 for federally owned CUs, calculated based on an evaluation table covering various factors such as threats and aggression (item V; IAT 2020a, 2020b); and (5) weighted score, where a value of 1 represents federally owned CUs and values below this represent lower hierarchies of conservation units (e.g., state, municipal CUs). Details and examples of ICMS-e calculation formulas are presented in Appendix S1. The result of the change in ΔQuc can be at most an

increase or loss of 45% of the transfer regarding the CU, either by an increase or a decrease in the quality score in the calculation table. The reopening of the Caminho-do-Colono road may directly affect item V (threats and aggression facing the CU). However, projecting the exact value of the score to be reduced if the road is reopened is challenging because it depends on the evaluation by the responsible agency - potentially even being completely removed, as per Article 18 of IAP Ordinance 263 of 28 December 1998 (IAT 1998). Thus, for municipalities where the withdrawal of ICMS-e would significantly impact the LI, we estimate the loss of score at different values (0.45, 0.25 and 0.10), resulting in different percentages of ICMS-e loss (45%, 25% and 10%, respectively), and then we subtracted this lost ICMS-e from the revenue for each year and updated the LI values. With these data, we conducted Wilcoxon tests for each municipality, adjusting LI as the response variable (y-axis) and the loss percentage groups (45%, 25%, and 10%) as predictor variables (x-axis), comparing each loss group with the reference group in which there is no ICMS-e loss.

According to Item II of Article 16 of IAP Ordinance 263 of 28 December 1998, part of the area of a CU may be considered to have unsatisfactory physical quality due to insufficient characteristics for its being fully identified with the management category of the respective area (IAT 1998). This may result in subtracting the area of the CU considered within the municipality. Thus, we estimated the LI with the reduced ICMS-e according to the percentage loss of quality score (45%, 25% and 10%) due to the reopening of the Caminho-do-Colono road in different scenarios of area loss exclusively from ParNa Iguaçu, without considering surrounding areas, in the municipality of Serranópolis do Iguaçu: (A) without loss in the calculation area; (B) with loss of the Caminho-do-Colono road route area considering a strip of 12 m by 17.5 km (-25.6 ha); (C) with loss of the route area plus a 100-m buffer (-200.6 ha); (D) with loss of the route area plus a 1.5-km buffer regarding the edge effect on vegetation biomass reported by Chaplin-Kramer et al. (2015; -2650.6 ha); and (E) with loss of the route area plus the area susceptible to increased illegal activities (Prasniewski et al. 2022; -10 025.6 ha). As the CU area used in the calculation and the ΔQua data for all years are not available, we first calculated all scenarios with the data from 2021, estimated a percentage change in each scenario and applied this percentage reduction for the remaining years. With these data, we conducted Wilcoxon tests for each municipality, with LI as the response variable (y-axis) and the percentage loss groups (45%, 25% and 10%) as predictor variables (x-axis), comparing each loss group with the reference group without an increase in ICMS-e.

The economic performance of municipalities before and after the closure of the Caminho-do-Colono road

To test the hypothesis that the closure of the Caminho-do-Colono road did not affect the economic performance of municipalities, we used historical economic data (1980–2021) on municipal revenues and expenses available from IPARDES (IPARDES 2023; Table S2). We conducted a Wilcoxon test for each municipality, where the LI metric described above was the response variable (y-axis) and the period when the road was open (1980–2000) and the period since its closure (2001–2022) were the explanatory variables (x-axis). Finally, we evaluated the effect on the regional economy, considering the sum of revenues and expenses from all municipalities, with and without ICMS-e and before and after the closure of the Caminho-do-Colono road, also using Wilcoxon tests. To ensure the robustness of the results, given that the period



from 1980 to 2022 was marked by some economic recessions in Brazil, we tested for correlation between municipal LIs and the variation in the Brazilian gross domestic product (GDP) during this period – available from the Time Series Management System of the Central Bank (BCB 2023). However, no significant correlation was found (Table S3).

Results

Importance of ParNa Iguaçu for maintaining native vegetation cover

Due to deforestation, the amount of native forest outside the National Park boundaries significantly decreased between 1985 and 2020, while within the National Park the amount of native forest remained virtually unchanged (F = 172.35, p < 0.001; Fig. S1). Over the 31-year period, ParNa Iguaçu retained 95.6% of its area covered by native vegetation. Conversely, the native vegetation cover outside the National Park, which was 13.18% (20 468.65 ha) in 1988, decreased to 9.59% (14 884.32 ha) during the evaluated period. The area outside the National Park lost 27.28% or 5584.33 ha of its native vegetation over the 31 years.

Importance of ParNa Iguaçu for the economy of the municipalities

Considering the 13 municipalities either overlapping or neighbouring ParNa Iguaçu, the ICMS-e generated by this CU significantly contributes to the LI of the municipalities of Serranópolis do Iguaçu (W = 388, p < 0.001) and Céu Azul (W = 293, p = 0.011; Fig. 2a & Table 1). The withdrawal or loss of ICMS-e resources transferred by the state of Paraná to these municipalities would generate a deficit in public accounts, with LI reductions from 1.03 to 0.91 for the municipality of Serranópolis do Iguaçu and from 1.02 to 0.94 for Céu Azul (Fig. 3a).

Economic performance of municipalities before and after the closure of the Caminho-do-Colono road

None of the municipalities overlapping or neighbouring ParNa Iguaçu showed a higher LI while the Caminho-do-Colono road was open, and after the closure of the Caminho-do-Colono road the municipalities of Foz do Iguaçu (W = 125, p = 0.008), Matelândia (W = 142, p = 0.025), Medianeira (W = 136, p = 0.017) and Vera Cruz do Oeste (W = 67, p < 0.001; Fig. 2b & Table 1) experienced surpluses in their public accounts. When considering the entire region composed of the 13 municipalities overlapping or neighbouring the National Park (sum of the region's revenues divided by the sum of the region's expenses), the period after the closure of the Caminho-do-Colono road showed a surplus compared to the period when the road was open (W = 137, p = 0.018; Fig. 2b & Table 1).

Impacts of reopening the Caminho-do-Colono road on the economic performance of the municipalities

If the quality score of the CU is impacted by the reopening of the Caminho-do-Colono road, a 25% reduction in transfer would affect the LI of Serranópolis do Iguaçu municipality (W = 310, p = 0.002), and a 45% reduction would negatively impact the LI of Céu Azul municipality (W = 287, p = 0.018; Fig. 3a & Table 2). Additionally, if the satisfactory area for ICMS-e calculation is altered due to the Caminho-do-Colono road reopening in Serranópolis do Iguaçu municipality, only the reduction in


scenario E (outlined above; $-10\ 025.6$ ha) would have a significant impact on the LI, reducing it from 1.03 to 0.95 (W = 326, p < 0.001; Fig. 3b & Table 3). This worsens when combined with the 45% reduction – for example, potentially reducing the LI from 1.03 to 0.88 (W = 370, p < 0.001; Fig. 3b & Table 3).

Discussion

The National Park ensures the maintenance and persistence of forest cover within its territory over time, while native forests in the surrounding areas continue to diminish, ensuring the continuity of ecosystem processes and services that are not generated to the same extent in deforested areas. Locally, the maintenance of natural forests and water sources is rewarded through financial transfers by state governments, especially by Paraná, the pioneering state in implementing ICMS-e. Loss of this compensation could negatively affect the financial health of these municipalities. Although the values of ICMS-e do not affect the LI of the region as a whole, possibly because larger municipalities with diversified revenues do not depend on these values, smaller municipalities rely on this resource to maintain their financial balance. This demonstrates the importance of the National Park not only for biodiversity and ecosystem services, but also - although little recognized - for local economies.

Reduction of the remaining forest to the few small fragments in the landscape surrounding ParNa Iguaçu is a result of the historical and cultural context of land occupation from 1900 to 1990, which expanded from the coast to the western part of the state of Paraná in the so-called 'march to the west' (Gubert-Filho 2010). This colonization expansion reached the western part of the state c. 1920, and many families descended from European immigrants - mainly from the states of Santa Catarina and Rio Grande do Sul settled in the ParNa Iguaçu region, subsidized by the colonization companies and real estate agencies of the time, many of which were also logging companies. The suppression of native forests occurred primarily due to the expansion of the timber trade, mainly of araucaria (Araucaria angustifolia) and peroba (Aspidosperma polyneuron), and, subsequently, the progressive conversion, mainly in the 1950s, of these areas into small-scale agriculture and large areas of pasture, a transformation that continued until the mid-1990s (Priori et al. 2012). Finally, in the last 20 years, these pastures have been converted to soybean and corn monocultures (MAPBIOMAS 2022). The creation of ParNa Iguaçu in 1939 allowed for the maintenance of native forest cover, protecting it from extractive territorial expansion throughout this period, marking the contrast observed in land cover around the National Park. This reinforces the effectiveness of establishing CUs (especially full-protection CUs) as a strong public policy for environmental conservation and preservation (Brocardo et al. 2022).

Anthropogenic disturbances can cause a reduction in carbon stocks in forests, mainly through reduction and fragmentation, which lead to increased forest edges and allow for greater wind action, higher temperatures and lower humidity. These factors lead to increased plant mortality rates (Laurance & Curran 2008), resulting in a reduction in carbon stocks (Chaplin-Kramer et al. 2015). Thus, the deforestation and environmental degradation that would be caused by the reopening of the Caminho-do-Colono road would directly affect the carbon stock in an area of 26.5 ha (17.5 km \times 12.0 m). Indirectly, this impact would be much greater due to edge effects (Chaplin-Kramer et al. 2015). The reopening of the Caminho-do-Colono road has the potential to compromise the



(a) (b) Capitão Leônidas Marques Capitão Leônidas Margues Capanema Capanema 1.10 1.10 1.10 1.2 1.05 1.05 1.05 1.1 1.00 1.00 1.00 1.0 0.95 0.95 0.9 0.95 Without Closed With With Without Open Open Closed Céu Azul Foz do Iguaçu Céu Azul Foz do Iguaçu 1.2 1.1 .075 12 1.1 .050 1.0 1.0 1.1 1.025 1.0 0.9 0.9 1.000 0.9 0.8 0 975 With Without With Without Open Closed Open Closed Lindoeste Matelândia Lindoeste Matelândia 1.2 1.2 1.1 1.1 1.1 1.1 1.0 1.0 1.0 1.0 0.9 0.9 0.9 With Without With Without Open Closed Open Closed Medianeira Santa Lúcia Medianeira Santa Lúcia 1.2 1.10 1.1 1.1 1.05 1.1 1.0 1.0 1.00 1.0 0.9 0.95 0.9 0.9 With Without With Without Open Closed Closed Open Santa Tereza do Oeste Santa Terezinha de Itaipu Santa Tereza do Oeste Santa Terezinha de Itaipu 1.15 1.1 1.2 1.2 1.10 1.05 1.1 1.1 1.0 1.0 1.00 1.0 0.9 0.9 0.95 0.9 With Without With Without Closed Closed Open Open São Miguel do Iguaçu Serranópolis do Iguaçu São Miguel do Iguaçu Serranópolis do Iguaçu 1.15 1.10 1.1 1.10 1.1 1.0 1.05 1.00 0.9 1.0 1.00 0.8 0.90 0.95 Without With Without Closed With Open Closed Open Vera Cruz do Oeste Região Vera Cruz do Oeste Regiao 1.08 -1.10 1.1 1.04 1.1 1.05 1.00 1.0 1.00 1.0 0.96 0.9 0.95 With Without With Without Open Closed Open Closed ICMS-e provided by ParNa Iguacu Caminho-do-Colono situation

ability of ParNa Iguaçu to maintain viable populations of various species, increasing the frequency of illegal activities such as hunting, fishing and extraction of palm hearts (*Euterpe edulis*) in an area of up to 10 000 ha (Prasniewski et al. 2022). Additionally, a road poses a severe risk of collisions for species such as the jaguar (*Panthera onca*; Brocardo et al. 2019), similarly to what has happened in Morro do Diabo State Park, where, in less than 1 week, two individuals of this species were run over on the highway that cuts through the State Park (G1 2023).

Liquidity Index

The environmental degradation that could be caused by reopening the Caminho-do-Colono road would also have direct impacts on the economies of municipalities overlapping or neighbouring ParNa Iguaçu because for some municipalities the ICMS-e values received for the conservation of forest environments have significant economic importance. Our results show that the collected ICMS-e represents a significant contribution to the revenue of the municipalities of Céu Azul and Serranópolis do Iguaçu, allowing for a surplus in these municipalities. Losses due to the Caminho-do-Colono road would be expected because the percentage that each municipality receives in ICMS-e transfer is based on how much it protects and conserves the National Park. The municipalities of Serranópolis do Iguaçu and Céu Azul would have their economic balance affected if there were a reduction in the transfer of this resource by 25% and 45%, respectively, solely due to the reduction in environmental quality scores. The municipality of Serranópolis do Iguaçu is the most dependent on ICMS-e from ParNa Iguaçu because the Caminho-do-Colono route is within its territorial limits; the reopening of this road could result in a financial deficit of up to 12% per year.

Contrary to what is argued by supporters of reopening the Caminho-do-Colono road, the financial balances of the municipalities, especially Capanema and Serranópolis do Iguaçu, were not



Table 1. Wilcoxon test results for scenarios with and without ecological Imposto sobre Circulação de Mercadorias e Serviços (ICMS-e) and periods when the Caminhodo-Colono road was open (1980–2001) and since its closure (2001–2022). The one-tailed test (right) indicates that the Liquidity Index was higher when the Camino-do-Colono road was open, whereas the one-tailed test (left) indicates the opposite. Values in bold indicate statistically significant values.

				Before and after closing the Caminho-do-Colono road			
	ICMS-e			P-value			
Municipality	W	P-value	W	One-tailed (right)	Bicaudal	One-tailed (left)	
Capanema	255	0.397	241	0.215	0.430	0.792	
Capitão Leônidas Marques	243	0.584	160	0.937	0.132	0.066	
Céu Azul	293	0.011	211	0.598	0.823	0.411	
Foz do Iguaçu	238	0.672	125	0.993	0.016	0.008	
Lindoeste	267	0.250	94	0.806	0.411	0.205	
Matelândia	294	0.066	142	0.977	0.049	0.025	
Medianeira	233	0.765	136	0.984	0.035	0.017	
Santa Lúcia	246	0.533	73	0.709	0.615	0.308	
Santa Tereza do Oeste	219	0.270	78	0.836	0.350	0.175	
Santa Terezinha de Itaipu	234	0.746	165	0.753	0.512	0.256	
São Miguel do Iguaçu	243	0.584	200	0.700	0.618	0.309	
Serranópolis do Iguaçu	388	<0.001	24	0.911	0.203	0.102	
Vera Cruz do Oeste	234	0.746	67	1.000	<0.001	<0.001	
Region as a whole	256	0.382	137	0.983	0.036	0.018	

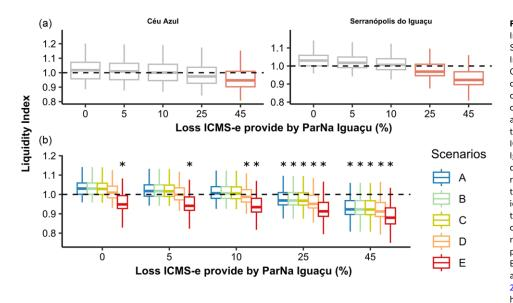


Figure 3. Possible reduction in ecological Imposto sobre Circulação de Mercadorias e Serviços (ICMS-e) and its impact on the Liquidity Index due to the reopening of the Caminho-do-Colono road. (a) Percentage reduction in ICMS-e due to reduction in the conservation quality scores of ParNa Iguacu, which can reach a maximum loss of 45% (boxplots in grey represents the percentages that did not show significant differences from the Liquidity Index). (b) Percentage reduction of ICMS-e in the municipality of Serranópolis do Iguaçu due to a reduction in the conservation quality scores of ParNa Iguaçu added to a reduction in the area of ParNa Iguaçu used in the calculation of ICMS-e in the following scenarios: A = no loss in the calculation area; B = loss of the area of the Caminho-do-Colono road: C = loss of the road area plus a 100-m buffer; D = loss of the road area plus a buffer of 1.5 km of edge effect on plant biomass (Chaplin-Kramer et al. 2015); and E = loss of the road area plus the area where illegal activities are likely to increase (Prasniewski et al. 2022). Asterisk (*) symbols indicate scenarios that had a Liquidity Index significantly lower than 1.

higher when the road was in operation. Far from it – some municipalities showed a surplus in the period when the road remained closed, such as Matelândia and Medianeira (from which Serranópolis do Iguaçu was emancipated in 1997). This demonstrates, for example, that these municipalities, even though they are on the route of the Caminho-do-Colono road, developed without needing this environmental setback, a result that was also found when analysing the economy of all municipalities together. Regional factors that undoubtedly influenced this development include increased agricultural production, industrialization and tertiary services; relevant national factors include increased economic development after the mid-2000s (Reolon 2007). The economic dependence on this road is therefore a fallacious argument (Kropf & Eleutério 2015), with municipalities satisfactorily overcoming the absence of this route.

Reopening the Caminho-do-Colono road would shorten (for a few) the distance between the municipalities of Serranópolis do Iguaçu and Capanema, although this shortcut would not serve to

shorten the transport route for major agricultural products, such as soybeans. The reopening of the road would intensify various environmental problems that impact the collective and the revenues of the municipalities. Furthermore, the reopening of this road would deprive the National Park of its role in maintaining native vegetation in the western and south-western portions of Paraná, where human occupation has left a significant trail of environmental degradation. Finally, the present study demonstrates the possible negative financial impacts on nearby municipalities if this road were to be opened, and it dismantles the argument that the region would prosper with this road, an argument that is not supported by history.

The fallacious nature of political discourse claiming that Bills 7123/2010 and 984/2019, which propose reopening of the Caminho-do-Colono road, are needed for the economies of municipalities near the National Park is contradicted both by the expected losses of revenue to these municipalities from ICMS-e and by the fact that the economic performance of these

Table 2. Wilcoxon test results for scenarios with percentage loss of ecological Imposto sobre Circulação de Mercadorias e Serviços (ICMS-e) due to reductions in the conservation quality score of ParNa Iguaçu with the reopening of the Caminho-do-Colono road. Values in bold indicate statistically significant values.

Municipality	Loss of ICMS-e	W	P-value
Céu Azul	45%	287	0.018
	25%	249	0.192
	10%	227	0.478
	5%	219	0.621
Serranópolis do Iguaçu	45%	343	0.000
	25%	310	0.002
	10%	252	0.165
	5%	232	0.398

Table 3. Wilcoxon test results for scenarios with percentage loss of ecological Imposto sobre Circulação de Mercadorias e Serviços (ICMS-e) and reduction of the satisfactory area in the calculation of ICMS-e due to the reopening of the Caminho-do-Colono road. Values in bold indicate statistically significant values.

Loss of ICMS-e	Scenario	W	P value
45%	А	343	<0.001
	В	343	<0.001
	С	343	<0.001
	D	348	<0.001
	E	370	<0.001
25%	А	310	0.0024
	В	310	0.0024
	С	311	0.0022
	D	324	<0.001
	E	348	<0.001
10%	А	252	0.1653
	В	252	0.1653
	С	254	0.1493
	D	288	0.0167
	E	336	<0.001
5%	А	232	0.3983
	В	232	0.3983
	С	235	0.3547
	D	266	0.0763
	E	329	<0.001
0%	В	210	0.7994
	С	211	0.7788
	D	246	0.2211
	E	326	<0.001

municipalities was not negatively affected by the closure of the road in 2001. These results add to other studies that demonstrate the environmental setbacks that would occur with the implementation of these proposals (Ortiz 2009, Prasniewski et al. 2020, 2022). The Caminho-do-Colono road is being used by politicians as an opportunity to exploit personal sentiments to obtain votes and to favour small groups to the detriment to the collective interest. Therefore, future studies and efforts should focus primarily on the sustainable use of the areas neighbouring ParNa Iguaçu. It is essential to document the benefits that municipalities can obtain from the expansion of protected areas, both in revenue and in ecosystem services associated with these natural regions. Instead of reducing or degrading the remaining natural vegetation, we should expand public policies - such as ICMS-e - that encourage the creation of natural areas. This would strengthen local and regional efforts to achieve global goals, such as Target 3 of the Kunming-Montreal Global Biodiversity Framework, which aims to conserve 30% of terrestrial and marine habitat by 2030.

Supplementary material. To view supplementary material for this article, please visit https://doi.org/10.1017/S0376892924000201.

Acknowledgements. We thank the staff at ICMBio (Iguaçu National Park) and other scientists who contributed information to our manuscript or read and made suggestions on the text.

Financial support. VMP thanks CNPq for the doctoral scholarship (Process 141645/2020-2). NS was supported by the Araucária Foundation (n° 09/2021). PMF's research is funded by the São Paulo State Research Support Foundation (FAPESP) 2020/08916-8, the Amazonas State Research Support Foundation (FAPEAM) 0102016301000289/2021-33, FINEP/Rede CLIMA 01.13.0353-00 and the National Council for Scientific and Technological Development (CNPq; Processes 31103/2015-4, 406941/2022-0 and 312450/2021-4). TS-S is supported by FAPEMAT (FAPEMAT-PRO.000274/2023) and IABS/CECAV (call 01/2023 – TCCE Vale ICMBio/Cecav).

Competing interests. The authors declare none.

Ethical standards. Our study does not involve humans or animals and is in accordance with national, local and institutional laws and requirements.

References

- Alvares CA, Stape JL, Sentelhas PC, Gonçalves JDM, Sparovek G (2013) Köppen's climate classification map for Brazil. *Meteorologische zeitschrift* 22: 711–728.
- Barros RC, Fonseca MG, Jardim MT, Vendramini VE, Damiani BCB, Julio CE (2020) Species of Cerambycinae (Insecta, Coleoptera, Cerambycidae) from east Paraná State (Brazil), with new geographic records. *Zootaxa* 4845: 1–25.
- BCB (2024) Sistema Expectativas de Mercado: Séries de Estatísticas. Banco Central do Brasil [www document]. URL https://www3.bcb.gov.br/expectati vas2/#/consultaSeriesEstatisticas
- Bernard, E, Penna LAO, Araújo E (2014) Downgrading, downsizing, degazettement, and reclassification of protected areas in Brazil. *Conservation Biology* 28: 939–950.
- Brazil (1939) Decreto-lei nº 1.035, de 10 de janeiro de 1939. Cria o Parque Nacional do Iguassú e dá outras providências. *Diário Oficial da União*: Section 1, Year 118, no. 2, p. 867, 11 January 1939 [www document]. URL https://encurtador.com.br/jHztX
- Brazil (1944a) Decreto-lei nº 6.506, de 17 de maio de 1944. Desapropria, por utilidade pública, terrenos situados no Território Nacional de Iguassú. *Diário Oficial da União*: Section 1, Year 123, no. 1, p. 8893, 19 May 1944 [www document]. URL https://encurtador.com.br/ar4qk
- Brazil (1944b) Decreto nº 6587, de 14 de junho de 1944. Incorpora ao Parque Nacional do Iguassu áreas que menciona. *Diário Oficial da União*: Section 1, Year 123, no. 1, p. 10,761, 16 June 1944 [www document]. URL https://encu rtador.com.br/kpko7
- Brazil (1981) Decreto nº 86.676, de 01 de dezembro de 1981. Fixa novos limites do Parque Nacional do Iguaçu no Estado do Paraná. *Diário Oficial da União*: Section 1, Year 160, no. 8, p. 22,837, 3 December 1981 [www document]. URL https://encurtador.com.br/jW2JF
- Brazil (1988) *Constituição da República Federativa do Brasil*. Brazil: Presidência da República [www.document]. URL https://www.planalto.gov. br/ccivil_03/constituicao/constituicao.htm
- Brazil (2000) Lei nº 9.985, de 18 de julho de 2000. Regulamenta o art. 225, § 1º, incisos I, II, III, e VII da Constituição Federal, institui o Sistema Nacional de Unidades de Conservação da Natureza e dá outras providências. *Diário Oficial da União*: Section 1, Year 179, no. 7, p. 4917, 19 July 2000 [www document]. URL https://encurtador.com.br/aKSsD
- Brocardo CR, da Silva MX, Feraciolli P, Cândido Junior JF, Bianconi GV, Moraes MFD, et al. (2019) Mamíferos do Parque Nacional do Iguaçu. Oecologia Australis 23: 165–190.
- Brocardo, CR, Szinwelski N, Cândido Júnior JF, Squinzani LI, Prasniewski VM, Limont M, Fadini RF (2022) Strengthening top-down strategies are also required for conservation of the Araucaria Forest. *Perspectives in Ecology and Conservation* 20: 300–302.



- Câmara dos Deputados (2023) Resultados da enquete do PL nº 984/2019 [www.document]. URL https://www.camara.leg.br/enquetes/2192602/resu ltados
- Chaplin-Kramer R, Ramler I, Sharp R, Haddad NM, Gerber JS, West PC, et al. (2015) Degradation in carbon stocks near tropical forest edges. *Nature Communications* 6: 1–6.
- Couto A (2010) Proposta de Lei nº 7123 de 2010. Institui a Estrada-Parque Caminho do Colono, no Parque Nacional do Iguaçu. Câmara dos Deputados, 2010 [www document]. URL https://rb.gy/cep062
- Couto A (2023) Proposta de Lei nº 7123 de 2010. Institui a Estrada-Parque Caminho do Colono, no Parque Nacional do Iguaçu [www.document]. URL https://shorturl.at/rH9os.
- Dean W (1995) With Broadax and Firebrand: The Destruction of the Brazilian Atlantic Forest. Berkeley, CA, USA: University of California Press.
- Fianco M, Szinwelski N, Faria LRR (2022) Katydids (Orthoptera: Tettigoniidae) from the Iguaçu National Park, Brazil. Zootaxa 5136: 1–72.
- G1 (2013) Deputados aprovam redação final do projeto que reabre Estrada do Colono. *G1 PR Oeste e Sudoeste, Curitiba*, 28 August 2013 [www.document]. URL https://shorturl.at/VjsjV
- G1 (2021) Câmara dos Deputados aprova urgência de projeto sobre reabertura de estrada no Parque Nacional do Iguaçu. G1 PR Oeste e Sudoeste, Curitiba, 9 June 2021 [www document]. URL https://shorturl.at/e9bpQ
- G1 (2023) Ameaçada de extinção, mais uma onça-pintada morre atropelada na rodovia que corta o Parque Estadual do Morro do Diabo; foi o 2º caso em menos de uma semana. G1 Presidente Prudente e Região, São Paulo, 28 April 2023 [www document]. URL https://shorturl.at/OKt8S
- Galindo-Leal C, Câmara IG (2005) *Mata Atlântica: Biodiversidade, Ameaças e Perspectivas.* Belo Horizonte, Brazil: SOS Mata Atlântica Conservação Internacional.
- Garcia JC, Baptiston KR (2014) Análise do Projeto de Lei nº 7.123/2010 'Estrada Parque Caminhos do Colono' à luz do princípio da proibição do retrocesso ambiental. *Direito à Sustentabilidade* 1: 103–121.
- Gubert-Filho FA (2010) O desflorestamento do Paraná em um século. In: C Sonda, SC Trauczynski (eds), Reforma Agrária e Meio Ambiente: Teoria e Prática no Estado do Paraná (pp. 15–27). Curitiba, Brazil: Kairós.
- IAT (1998) Portaria do nº 263, de 28 de dezembro de 1998. Diário Oficial do Estado do Paraná, 29 December 1998, Section 1, p. 10. Curitiba, Brazil: Instituto de Água e Terra [www document]. URL https://t.ly/vWiVs
- IAT (2020a) ICMS-e Índice de Conservação do Solo e da Água: Termo de Referência – Tábua de Avaliação. July 2020. Curitiba, Brazil: Instituto Ambiental do Paraná [www document]. URL https://t.ly/5_EDq
- IAT (2020b) Índice de Conservação do Solo e da Água (ICMS-e): Compilado de Tabelas e Modelos. July 2020. Curitiba, Brazil: Instituto Ambiental do Paraná [www document]. URL https://t.ly/hEivg
- IAT (2022) ICMS ecológico. Curitiba, Brazil: Instituto de Água e Terra [www document]. URL https://t.ly/w5xS5
- ICMBio (2018) Plano de manejo do Parque Nacional do Iguaçu. Instituto Chico Mendes de Biodiversidade [www document]. URL https://www.icmbio.gov. br/parnaiguacu/biodiversidade/90-plano-de-manejo.html
- ICMBio (2022) Dados geoespaciais de referência da cartografia nacional e dados temáticos produzidos no ICMBio. Instituto Chico Mendes de Biodiversidade [www document]. URL https://t.ly/PQCPF
- IPARDES (2023) Instituto Paranaense de Desenvolvimento Econômico e Social [www.document]. URL https://www.ipardes.pr.gov.br
- Joly CA, Metzger JP, Tabarelli M (2014) Experiences from the Brazilian Atlantic Forest: ecological findings and conservation initiatives. *New Phytologist* 204: 459–473.
- Kaplan JO, Krumhardt KM, Zimmermann N (2009) The prehistoric and preindustrial deforestation of Europe. *Quaternary Science Reviews* 28: 3016–3034.

- Kropf M, Eleuterio AA (2015) Estrada do Colono: Análise dos argumentos que subsidiam o conflito. Presented at VII SAPIS | II ELAPIS: Culturas e Biodiversidade: O presente que temos e o futuro que queremos. Florianópolis, Brazil.
- Laurance WF, Curran TJ (2008) Impacts of wind disturbance on fragmented tropical forests: a review and synthesis. *Austral Ecology* 33: 399–408.
- MAPBIOMAS (2022) Collection 6 of deforestation and regeneration series [www document]. URL https://mapbiomas.org/colecoes-mapbiomas-1
- Maria NC (2019) Proposta de lei nº 984 de 2019. Altera a Lei no 9.985, de 18 de julho de 2000, para criar a categoria de Unidade de Conservação denominada Estrada-Parque e institui a Estrada-Parque Caminho do Colono no Parque Nacional do Iguaçu. Brasília, Brazil: Câmara dos Deputados [www document]. URL https://rb.gy/ai4jpp
- Myers N, Mittermeier RA, Mittermeier CG, da Fonseca GA, Kent J (2000) Biodiversity hotspots for conservation priorities. *Nature* 403: 853–858.
- N7W (2022) Iguazu falls waterfalls in Brazil and Argentina. New Seven Wonders [www document]. URL https://nature.new7wonders.com/wonde rs/iguazu-fallsargentina-and-brazil/
- Ortiz RA (2009) Conservation versus development at the Iguaçu National Park, Brazil. *Ambientalia* 1: 141–160.
- Paraná (1991) Lei complementar nº 59/1991. Dispõe sobre a repartição de 5% do ICMS, a que alude o art. 2º da lei nº 9.491/90, aos municípios com mananciais de abastecimento e unidades de conservação ambiental, assim como adota outras providências. *Diário Oficial do Paraná*: Section 1, Year 170, nº 3609, p. 3876, 1 October 1991 [www document]. URL https://rb.gy/eesxw8
- Prasniewski VM, Szinwelski N, Bertrand AS, Martello F, Brocardo CR, Cunha J, et al. (2022) Brazil's Iguaçu National Park threatened by illegal activities: predicting consequences of proposed downgrading and road construction. *Environmental Research Letters* 17: 024024.
- Prasniewski VM, Szinwelski N, Sobral-Souza T, Kuczach AM, Brocardo CR, Sperber CF, Fearnside PM (2020) Parks under attack: Brazil's Iguaçu National Park illustrates a global threat to biodiversity. *Ambio* 49: 2061–2067.
- Priori A, Pomari LR, Amâncio SM, Ipoólito VK (2012) A história do Oeste Paranaense. In: A Priori (ed.), *História do Paraná: Séculos XIX e XX* (pp. 75–89). Maringá, Brazil: EDUEM.
- Reolon CA (2007) A Aglomeração Urbana da Soja: Cascavel e Toledo no Contexto da Metropolização na Mesorregião do Oeste do Paraná. Master's dissertation. Cascavel, Brazil: Universidade Estadual do Oeste do Paraná.
- Ribeiro MC, Metzger JP, Martensen AC, Ponzoni FJ, Hirota MM (2009) The Brazilian Atlantic Forest: How much is left, and how is the remaining forest distributed? Implications for conservation. *Biological Conservation* 142: 1141–1153.
- Salamuni R, Salamuni E, Rocha LA (2022) Parque Nacional do Iguaçu, PR Cataratas de fama mundial. In: C Schobbenhaus, DA Campos, ET Queiroz, ETM Winge, MLC Berbert-Born (eds), Sítios Geológicos e Paleontológicos do Brasil (pp. 313–321). Brasília, Brazil: CPRM.
- Straube FC, Urben-Filho A, Cândido Junior JF (2004) Novas informações sobre a avifauna do Parque Nacional do Iguaçu (Paraná). Atualidades Ornitológicas 120: 10–28.
- Tabarelli M, Aguiar AV, Ribeiro MC, Metzger JP, Peres CA (2010) Prospects for biodiversity conservation in the Atlantic Forest: lessons from aging humanmodified landscapes. *Biological Conservation* 143: 2328–2340.

Tallis H, Kareiva PM (2005) Ecosystem services – essay. *Current Biology* 15: 1–3.

- Trochez LFC, Tasistro IB, Duarte CF, de Almeida J, Ferreira LD, Vendruscolo GS, Lima LCP (2017) Apresentação checklist das fanerógamas do Parque Nacional do Iguaçu, Foz do Iguaçu-PR, Brasil. *Revista Latino-Americana de Estudos Avançados* 1: 71–102.
- UNESCO (2022) Iguaçu National Park. United Nations Educational and Cultural Organization [www document]. URL https://whc.unesco.org/en/li st/355